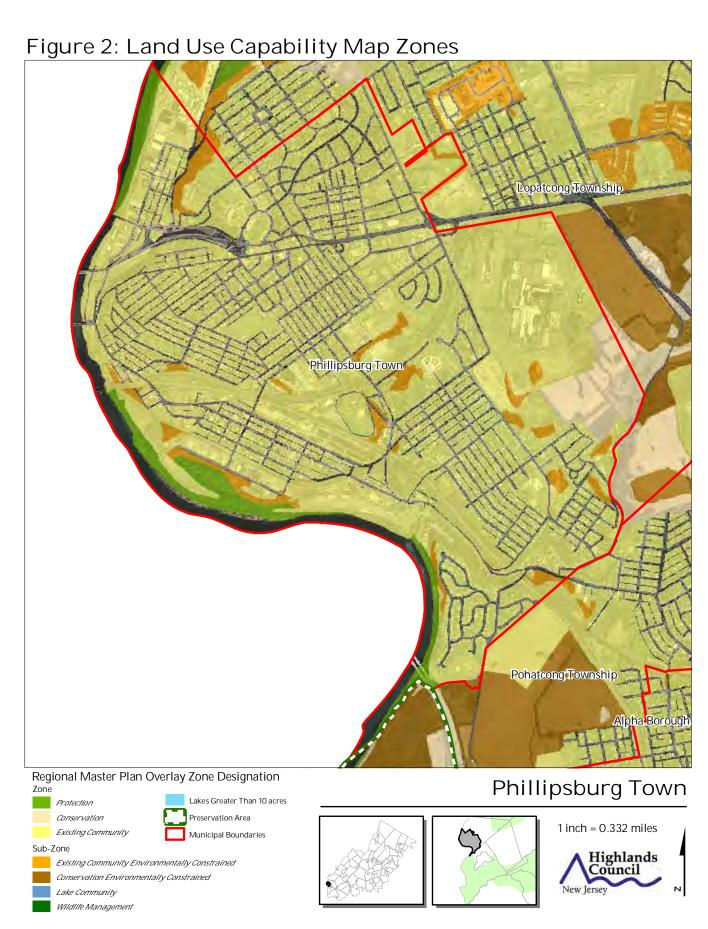


Figure 1: Phillipsburg Planning Area



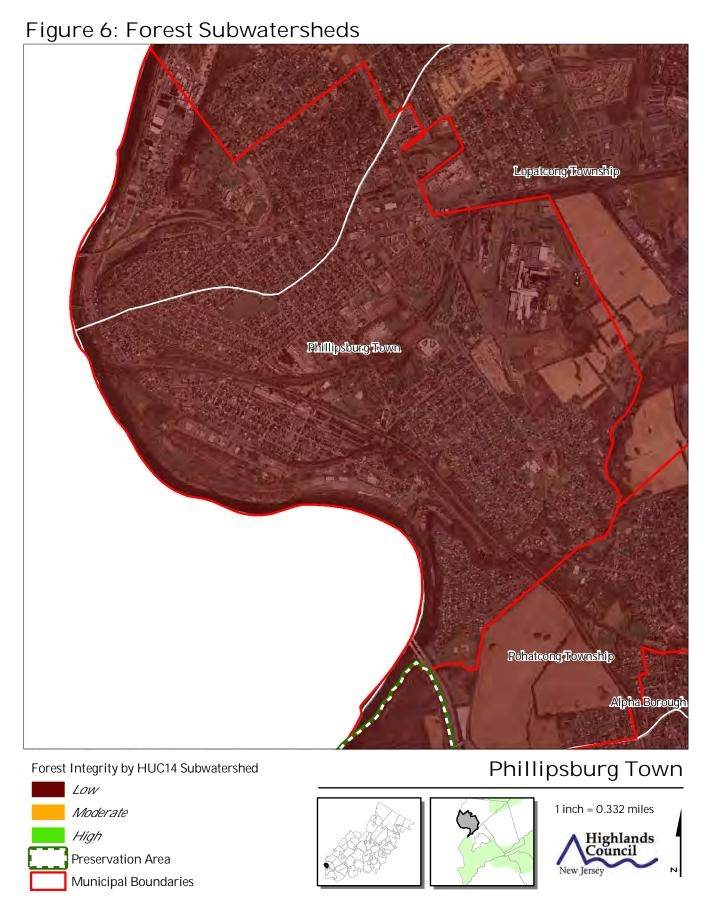


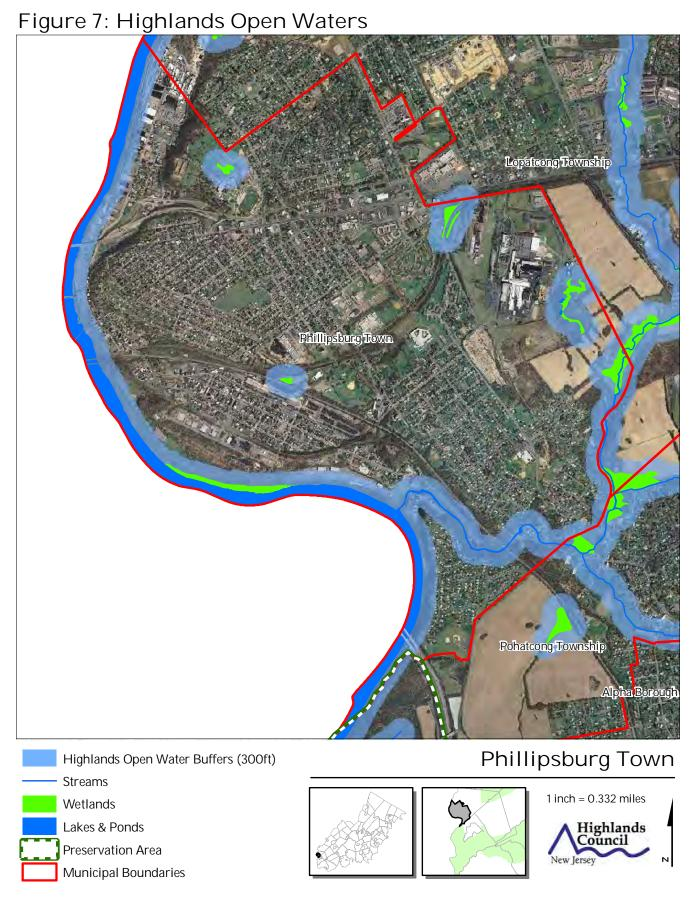
Lopateong Township Phillipsburg Town Pohatcong Township Phillipsburg Town **HUC 14 Subwatersheds** Stream Centerlines 1 inch = 0.332 miles Preservation Area Highlands Council Municipal Boundaries

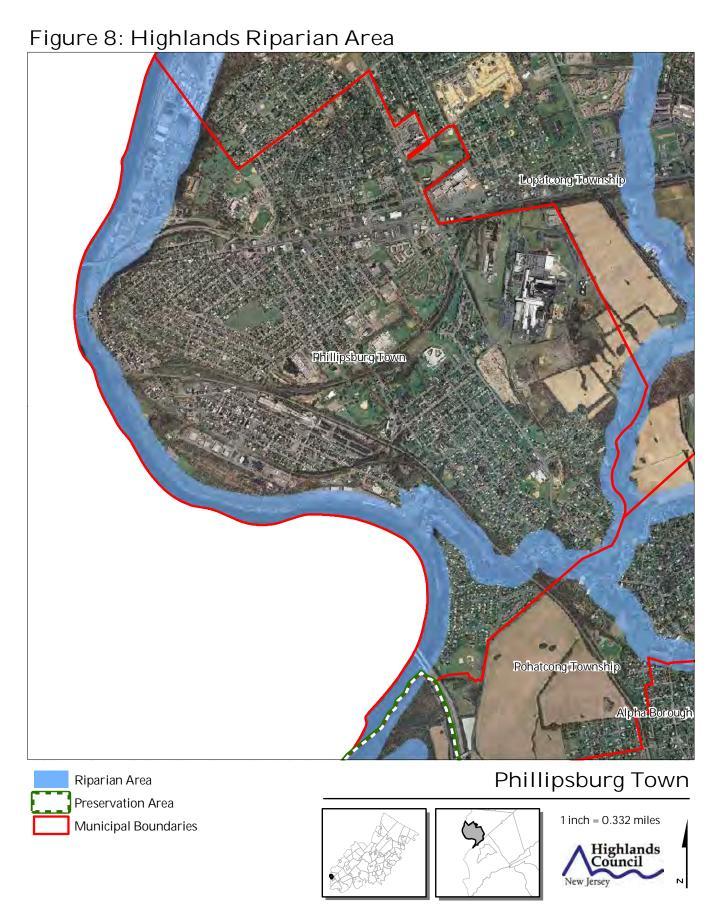
Lepateong Township Phillipsburg Town Pohatcong Township Phillipsburg Town Forest Resource Area Preservation Area 1 inch = 0.332 miles Municipal Boundaries Highlands Council

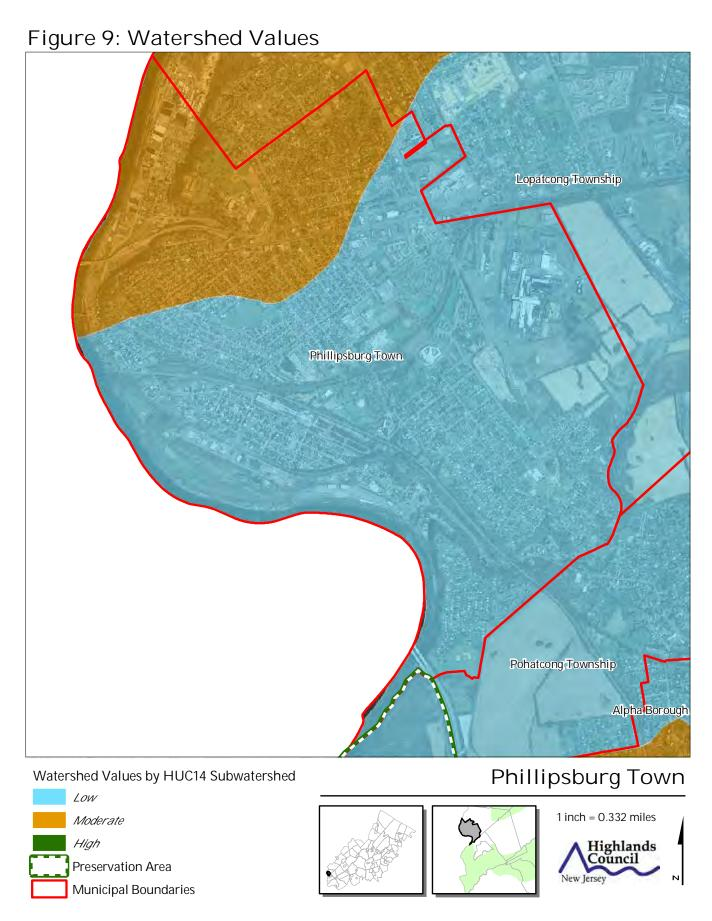
Figure 4: Forest Resource Area

Figure 5: Total Forest Area Lepateong Township Phillipsburg Town Pohatcong Township Phillipsburg Town Forested Areas Preservation Area 1 inch = 0.332 miles Municipal Boundaries Highlands Council









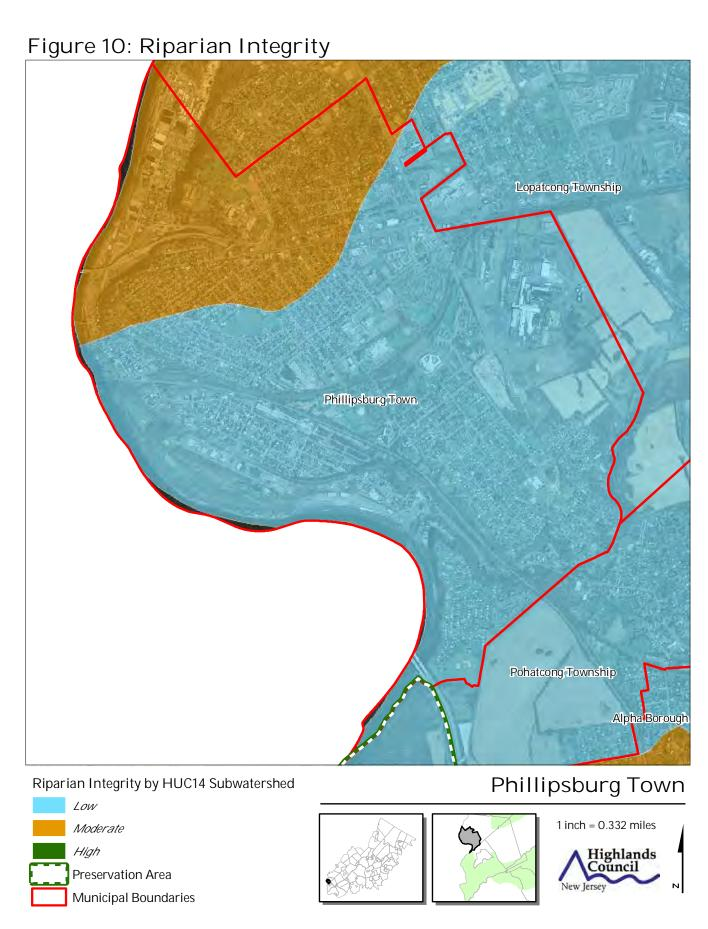




Figure 11: Steep Slope Protection Area

Preservation Area Municipal Boundaries

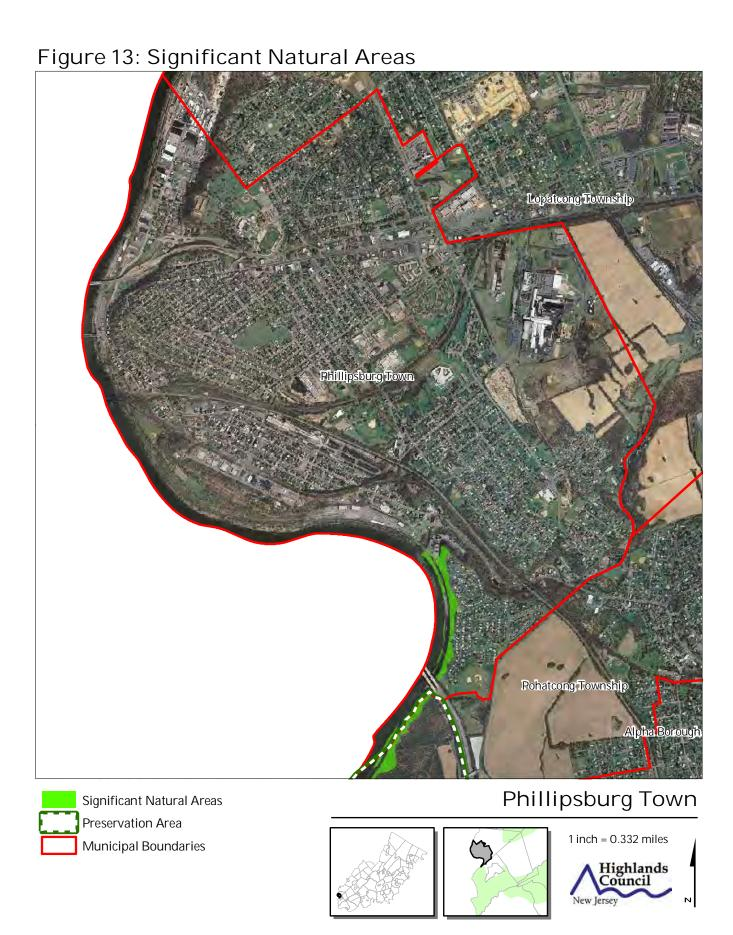
Phillipsburg Town

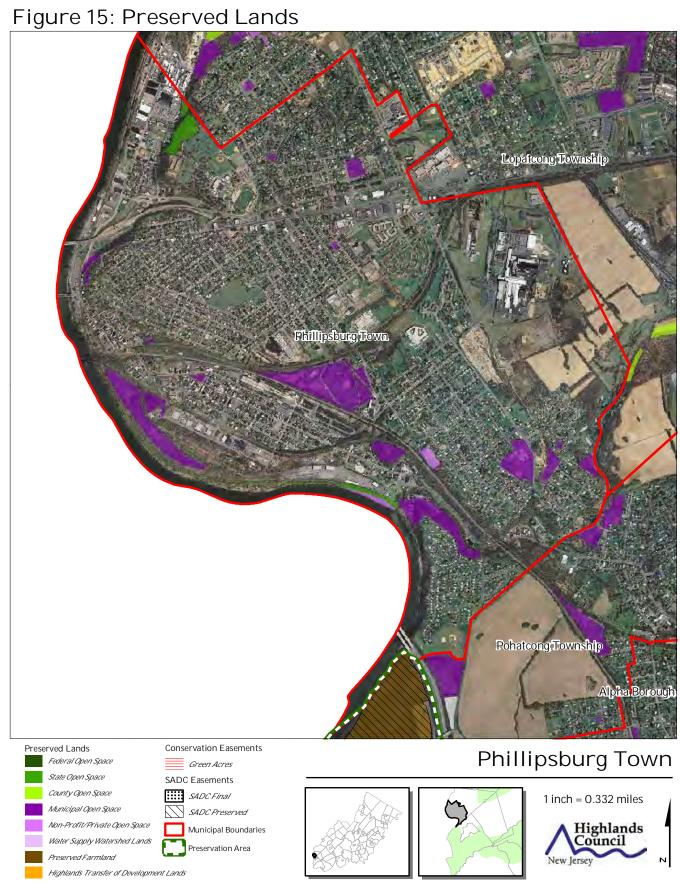




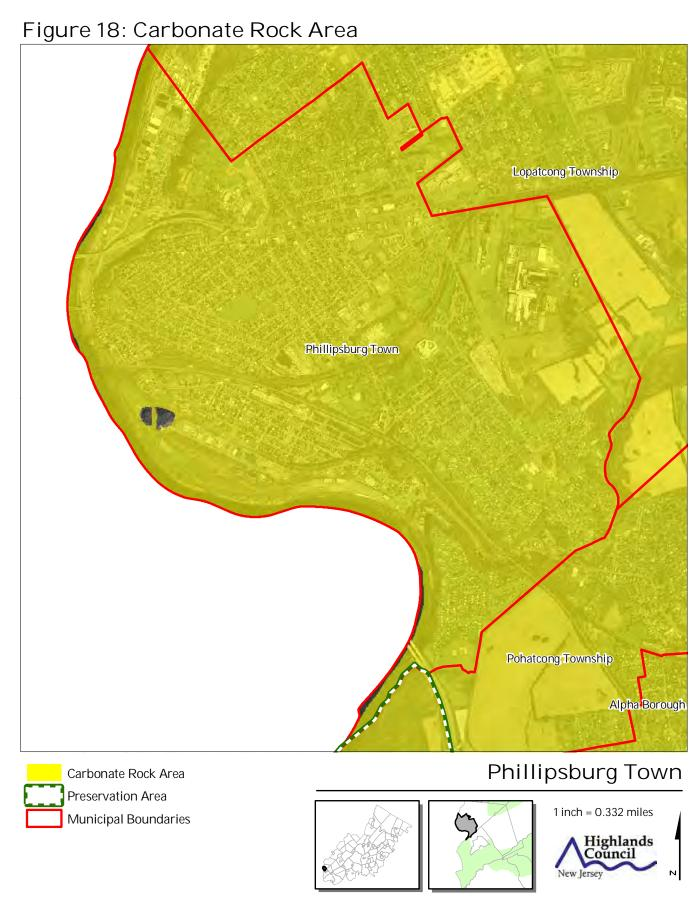
Lopateong Township Phillipsburg Town Pohatcong Township Phillipsburg Town Critical Wildlife Habitat Preservation Area 1 inch = 0.332 miles Municipal Boundaries Highlands Council

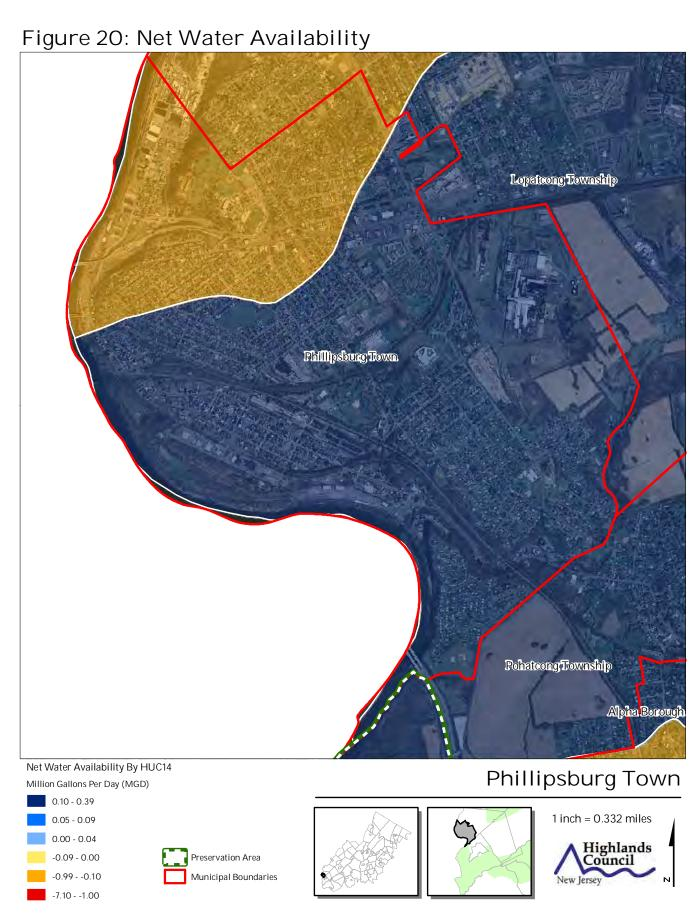
Figure 12: Critical Wildlife Habitat

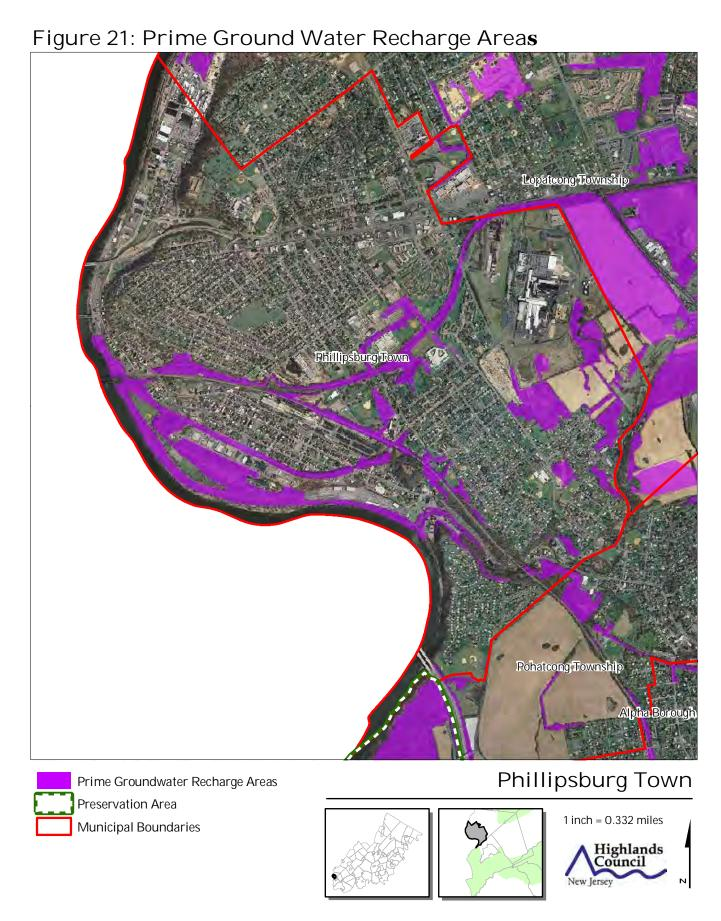


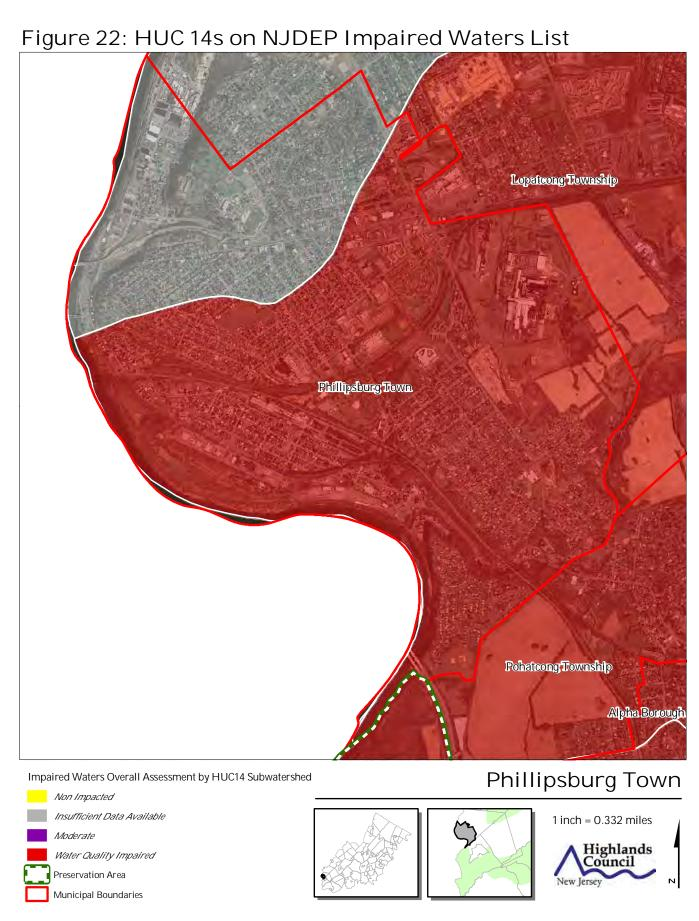


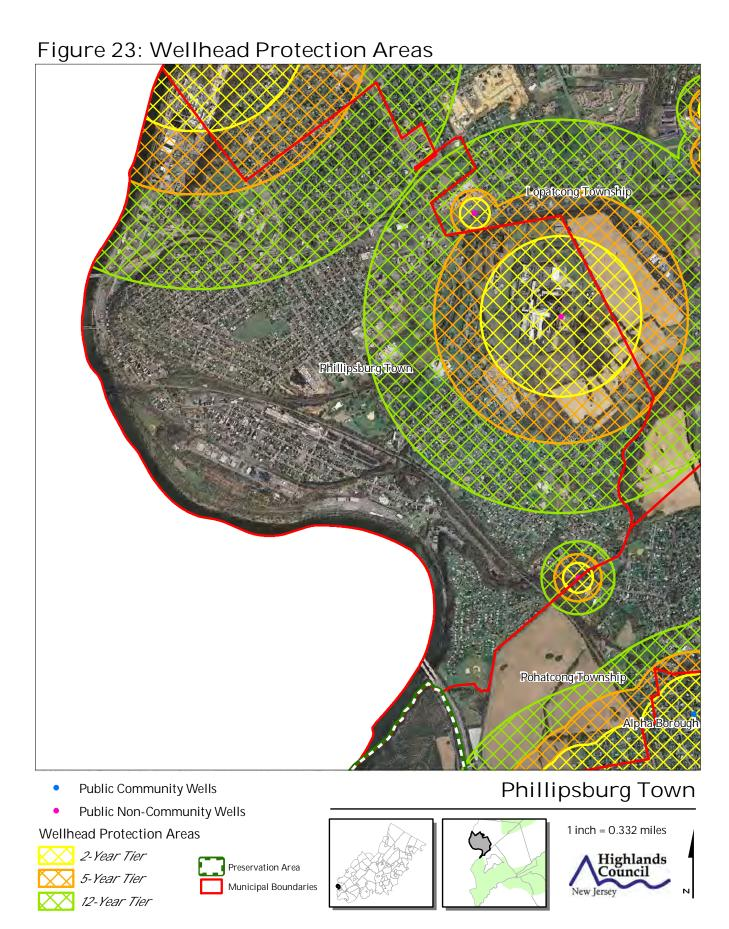
SEPTEMBER 2011

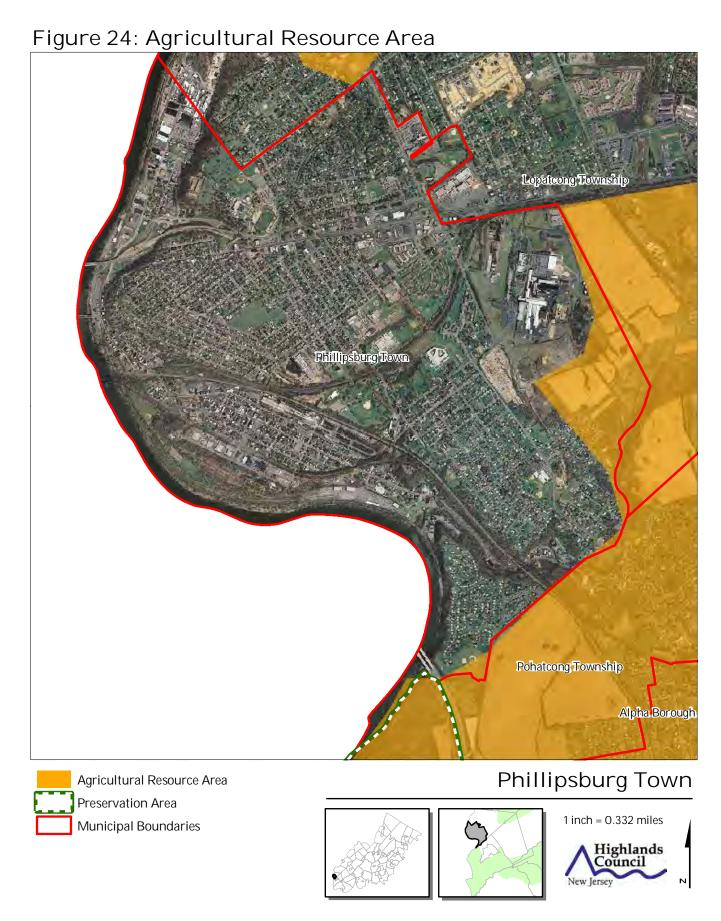


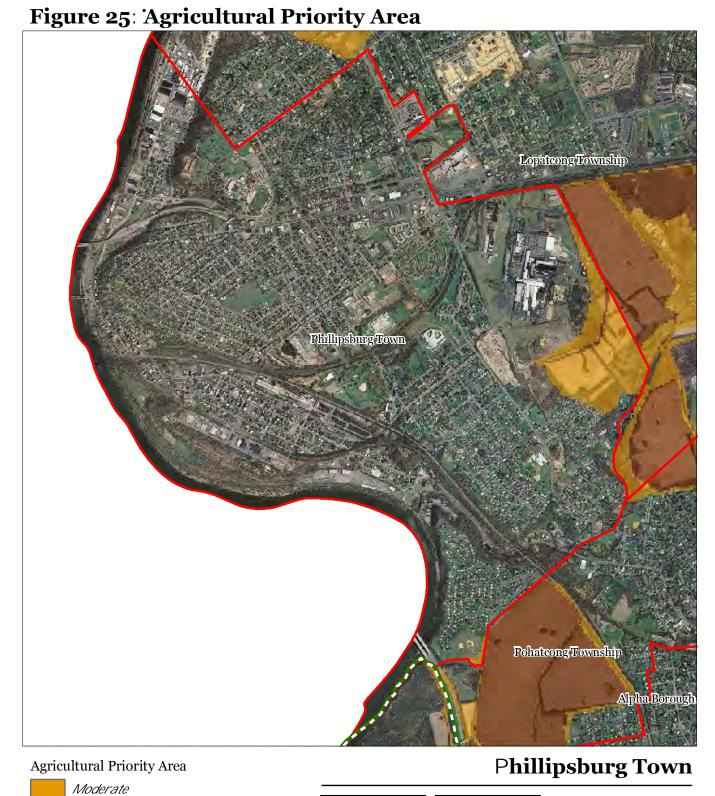




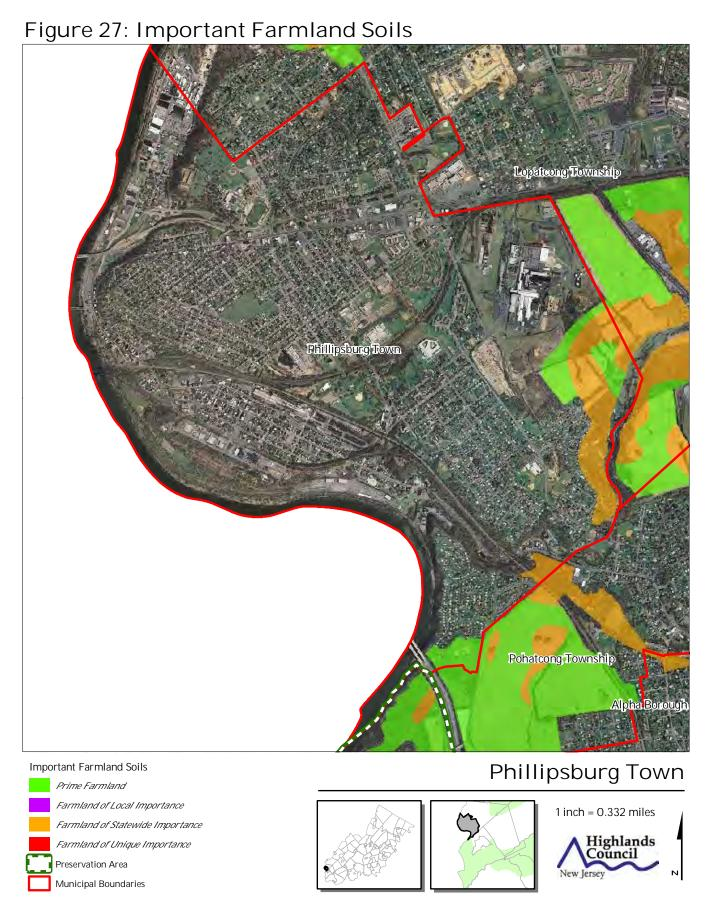


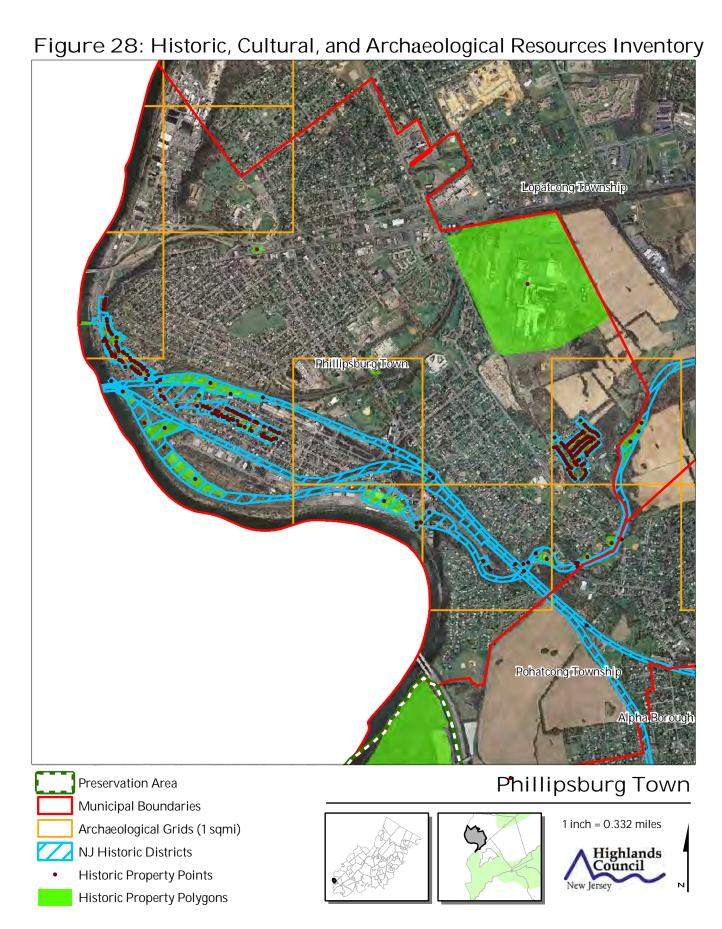




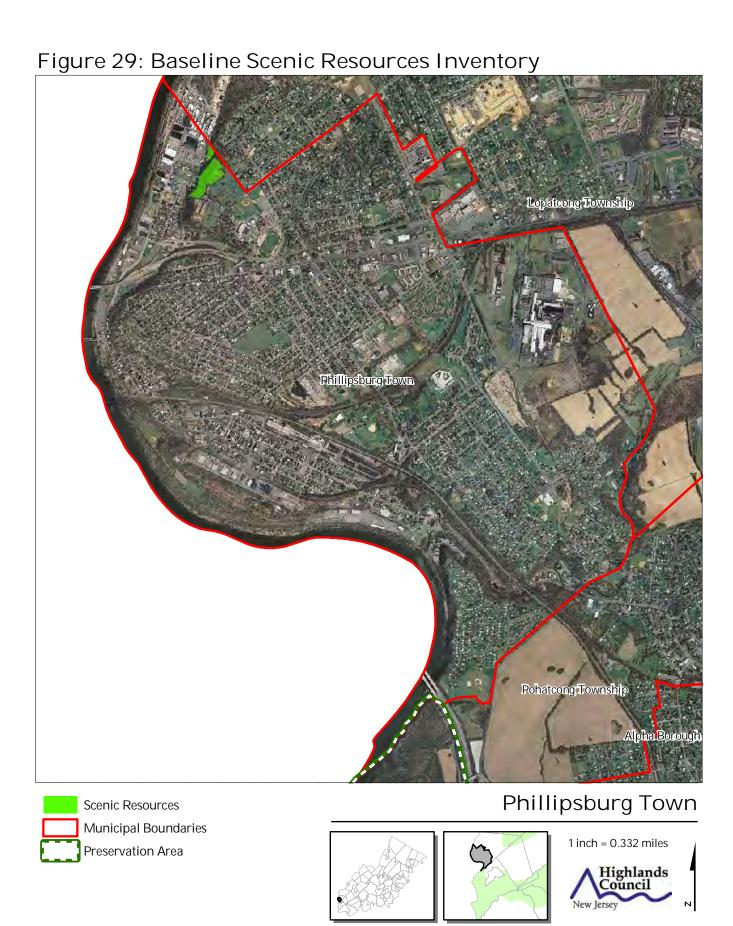


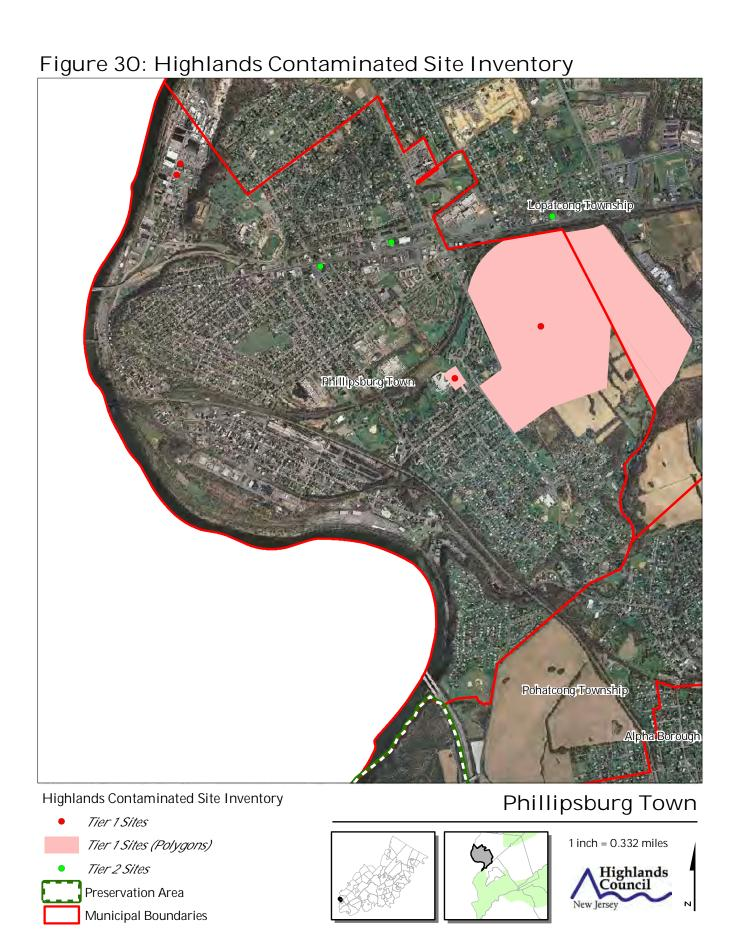


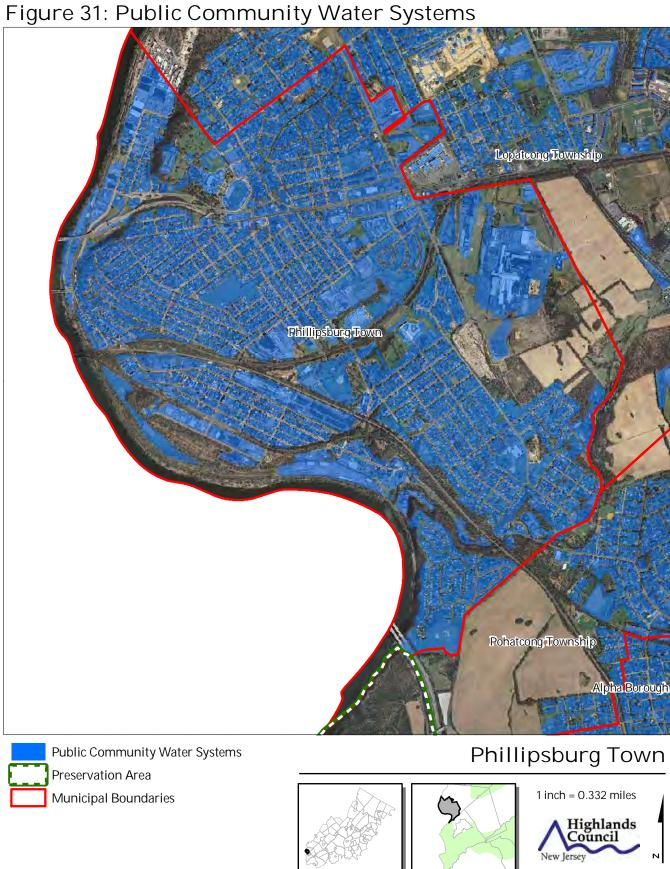




SEPTEMBER 2011

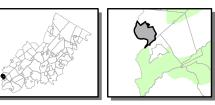


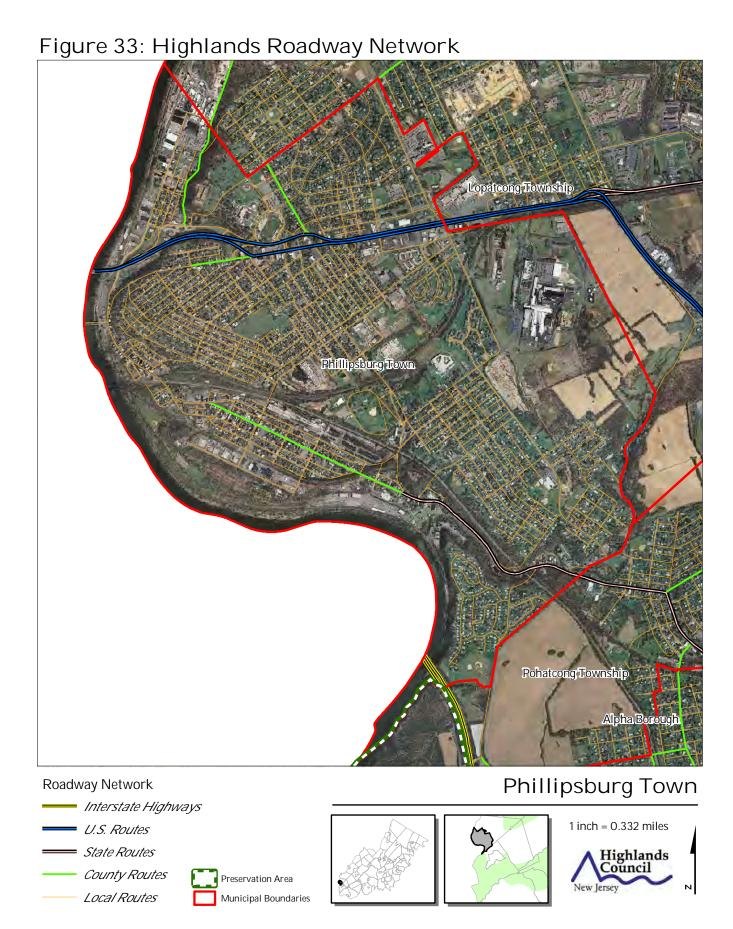












SEPTEMBER 2011

