

Regional Master Plan Overlay Zone Designation Zone Protection Conservation Existing Community Lakes Greater Than 10 acres Preservation Area Municipal Boundaries Sub-Zone Existing Community Environmentally Constrained Conservation Environmentally Constrained Lake Community Wildlife Management





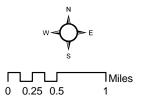
TOWNSHIP OF BEDMINSTER HIGHLANDS PRESERVATION AREA ELEMENT

2002 Land Use/Land Cover

Bedminster Township, Somerset County

May 2008

Exhibit



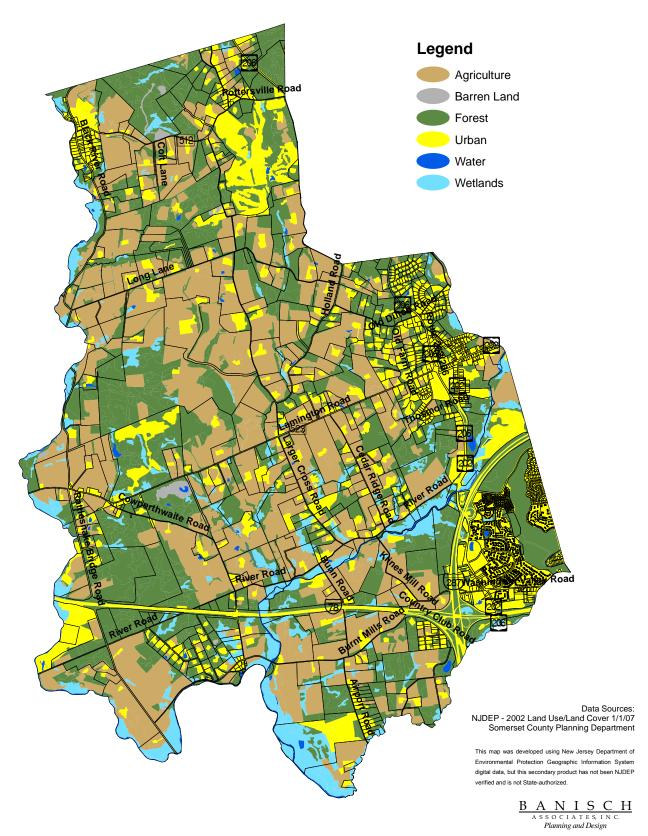
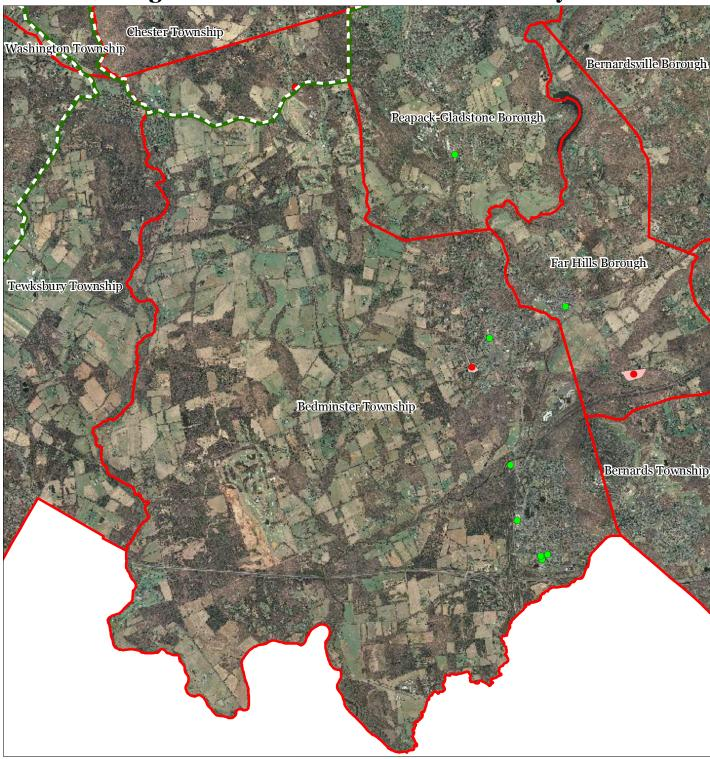


Exhibit C: Highlands Contaminated Site Inventory



Highlands Contaminated Site Inventory

- Tier 1 Sites
- Tier 1 Sites (Polygons)
- Tier 2 Sites

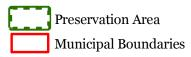






Exhibit E: Forest Resource Area

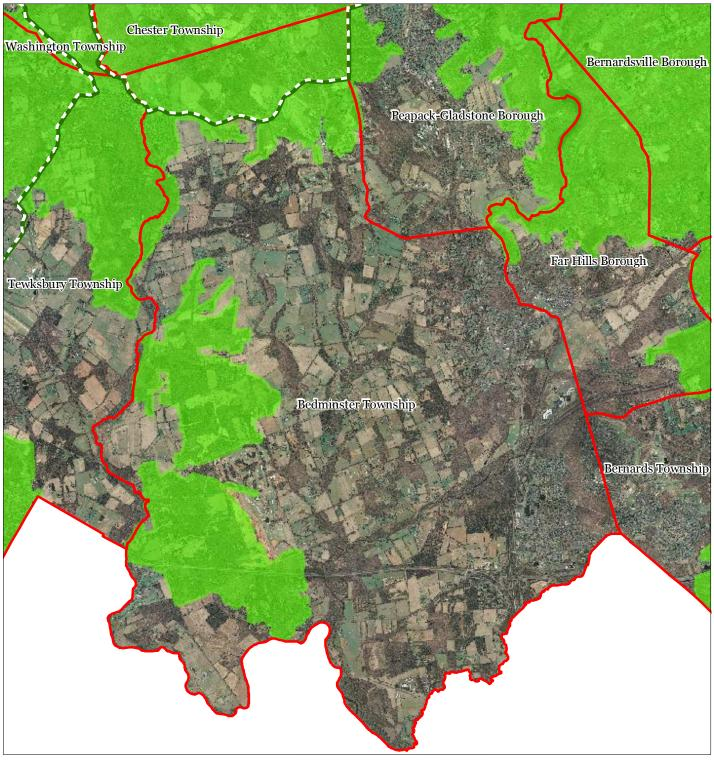










Exhibit F: Total Forest Area

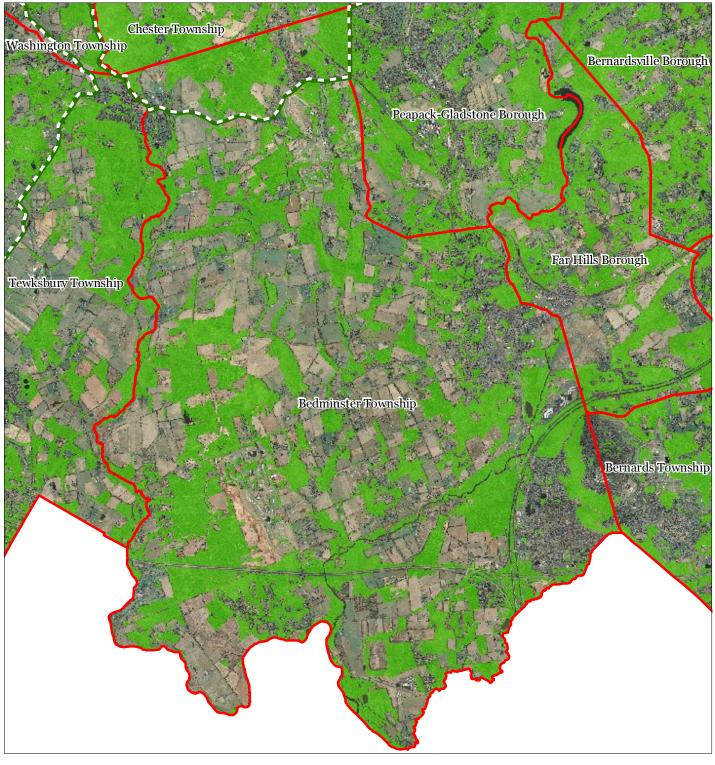








Exhibit G: Forest Subwatersheds

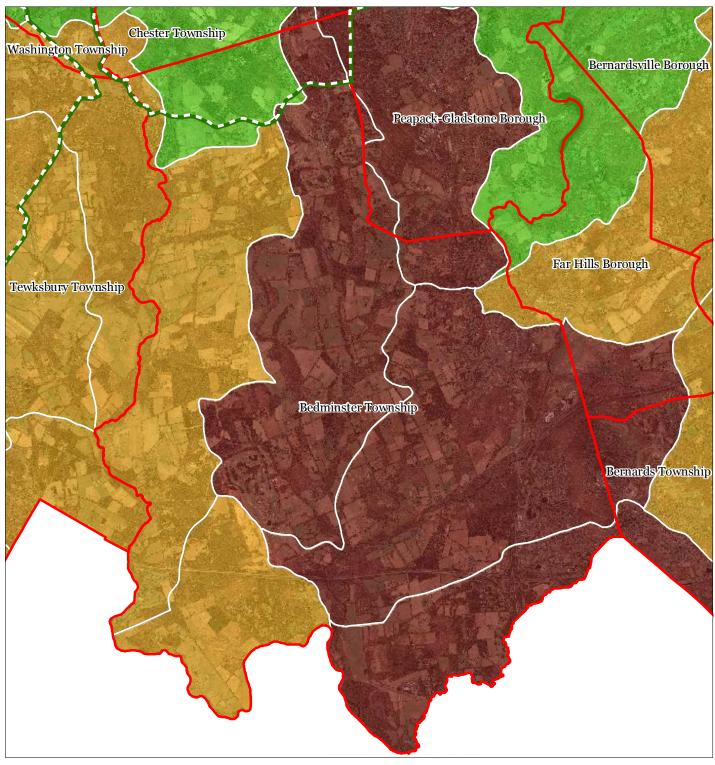










Exhibit H: Highlands Open Waters

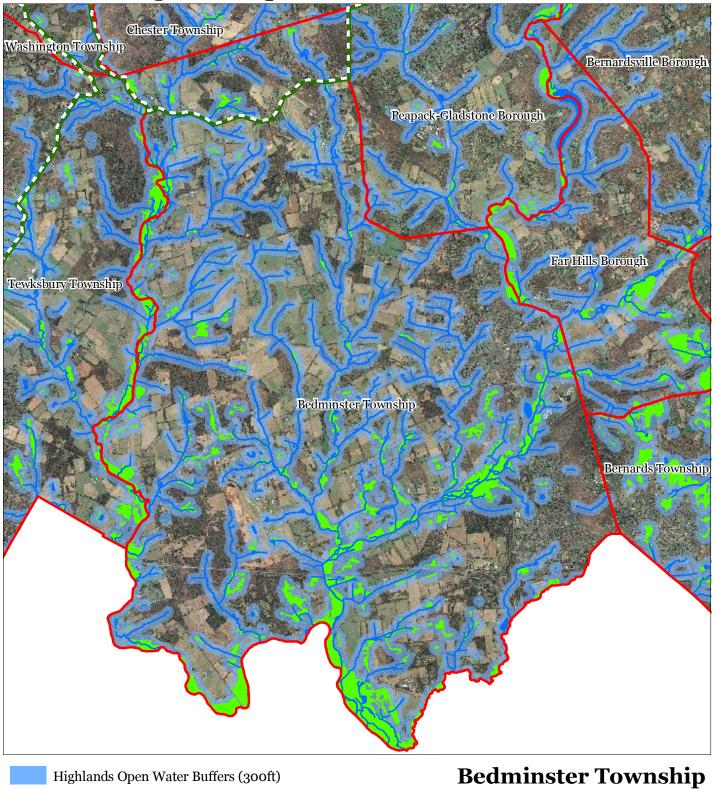








Exhibit I: Highlands Riparian Areas

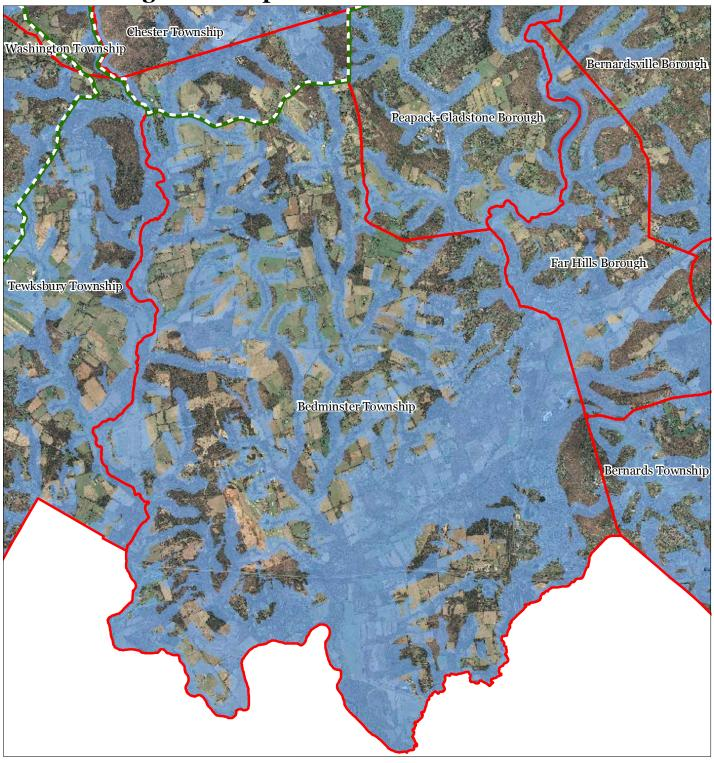
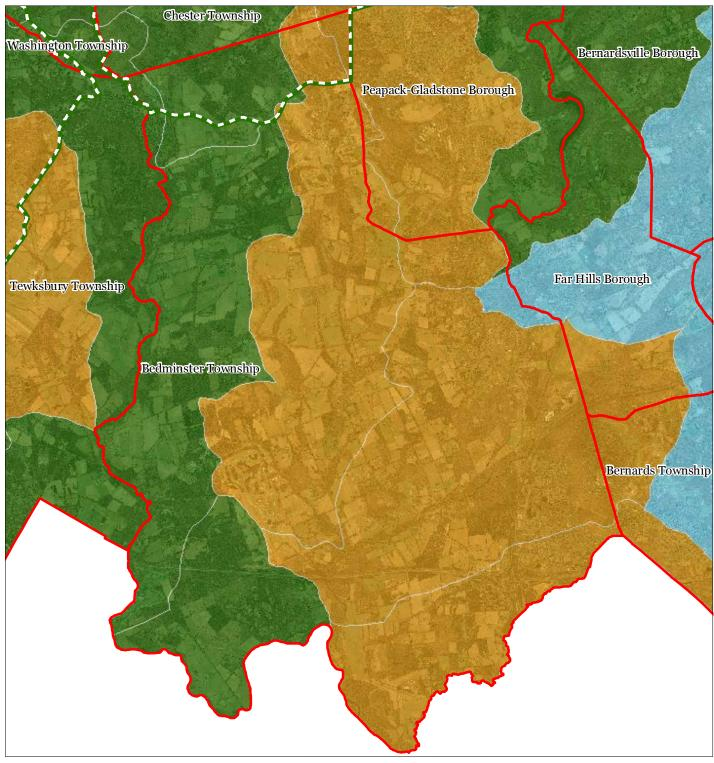








Exhibit J: Watershed Values

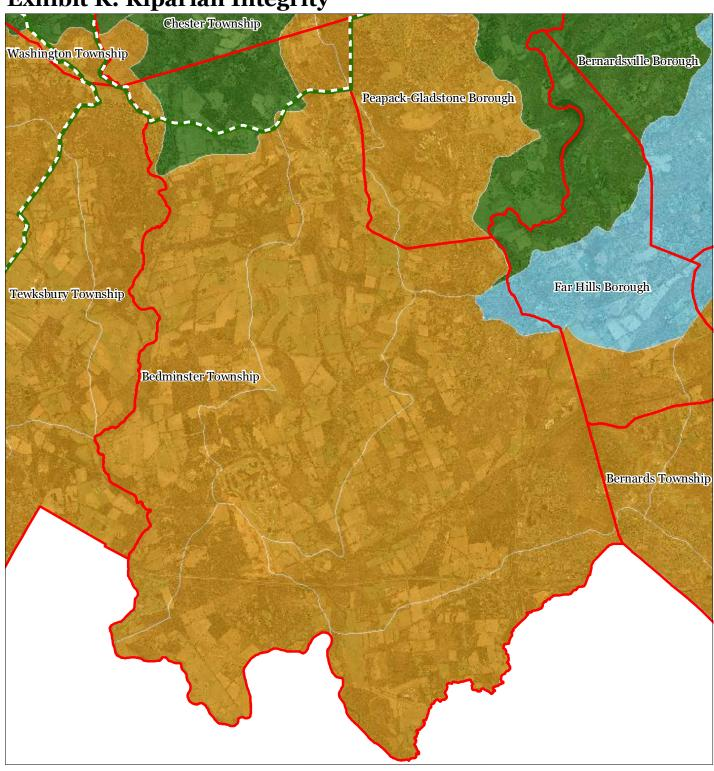


Watershed Values by HUC14 Subwatershed

Low Moderate High Preservation Area Municipal Boundaries



Exhibit K: Riparian Integrity



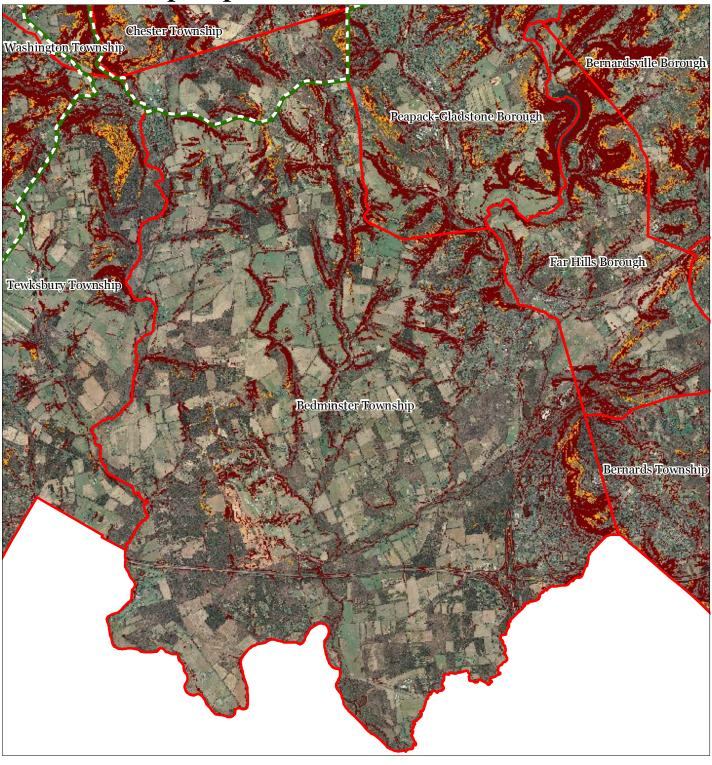
Riparian Integrity by HUC14 Subwatershed

Low Moderate High Preservation Area Municipal Boundaries





Exhibit L: Steep Slope Protection Areas





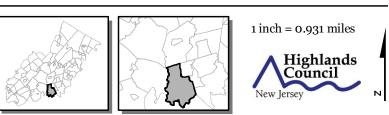


Exhibit M: Critical Wildlife Habitat

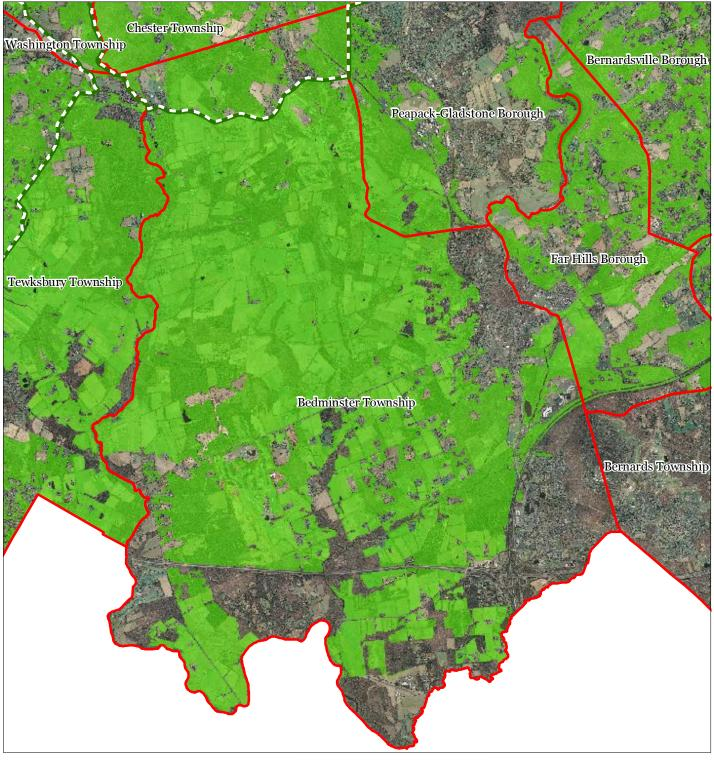
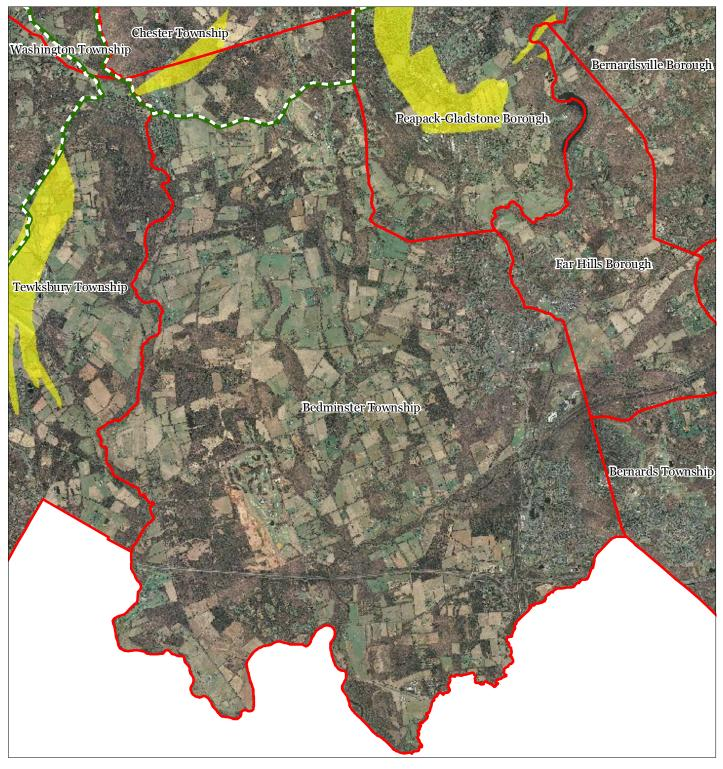








Exhibit P: Carbonate Rock Areas



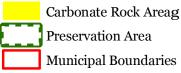
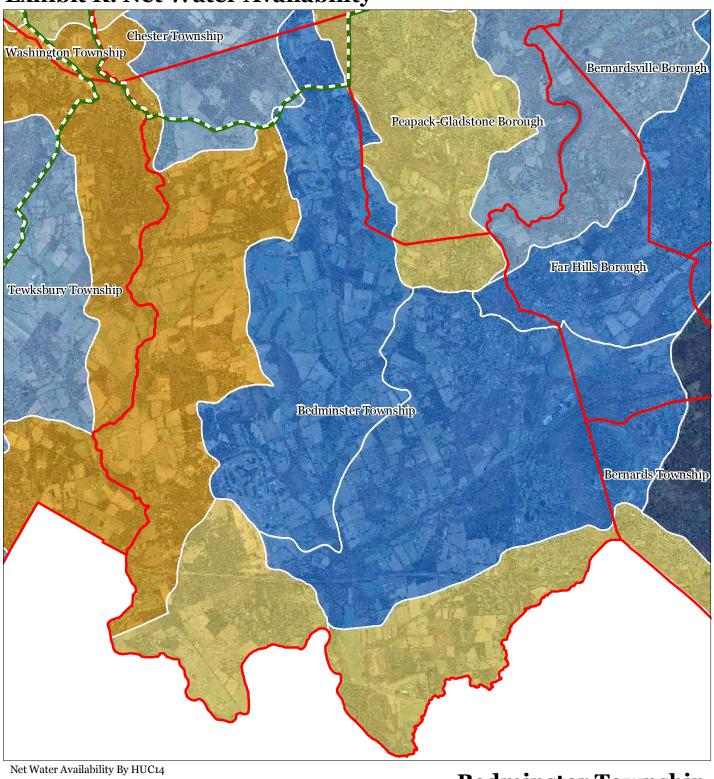







Exhibit R: Net Water Availability



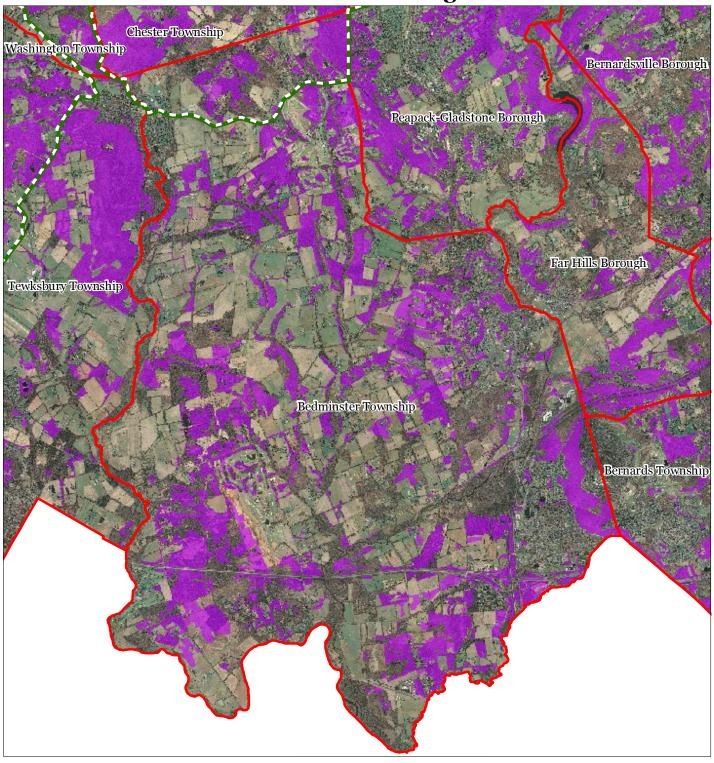


Bedminster Township 1 inch = 0.931 miles





Exhibit S: Prime Ground Water Recharge Areas



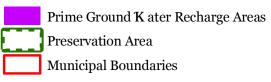
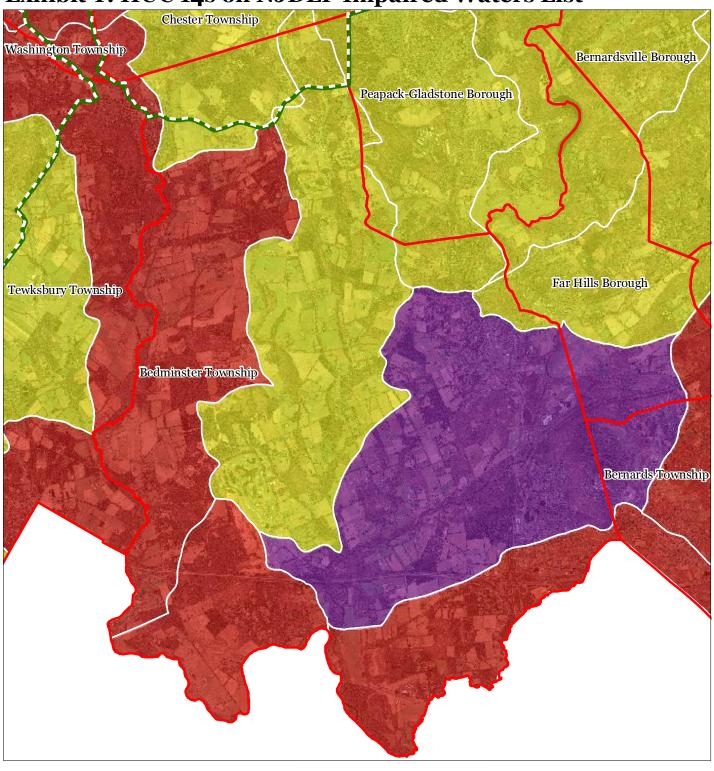






Exhibit T: HUC 14s on NJDEP Impaired Waters List



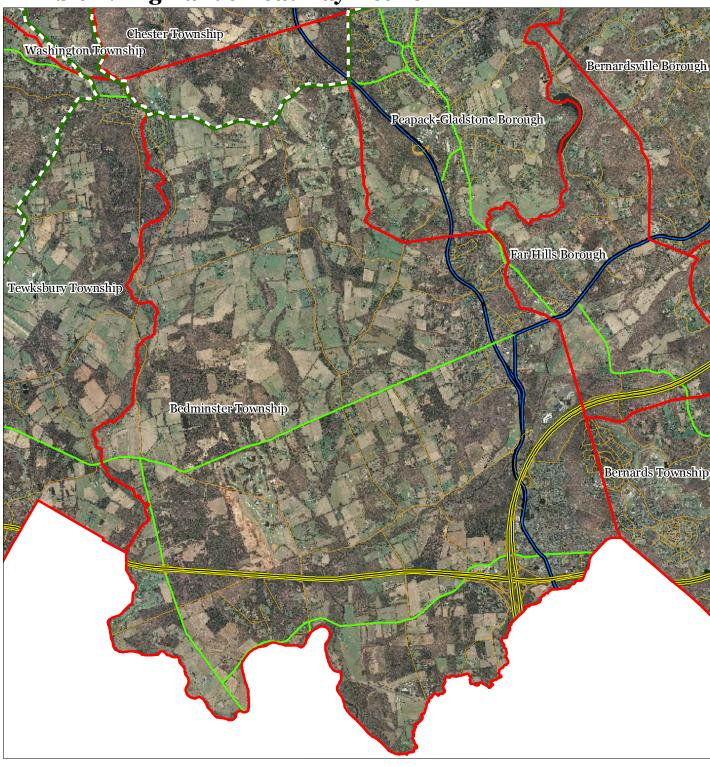
Impaired Waters Overall Assessment by HUC14 Subwatershed

Non Impacted
Insufficient Data Available
Moderate
Water Quality Impaired
Preservation Area
Municipal Boundaries





Exhibit Y: Highlands Roadway Network



Roadway Network

—— Interstate Highways

— U.S. Routes

— State Routes

County Routes

Local Routes








Exhibit Z: Highlands Transit Network

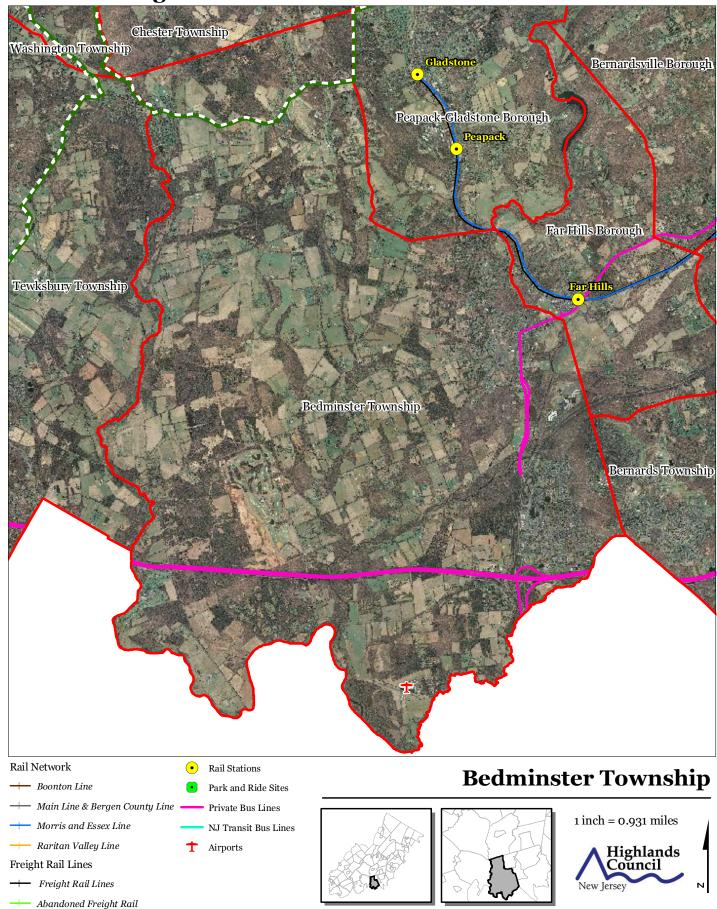


Exhibit AA: Preserved Lands

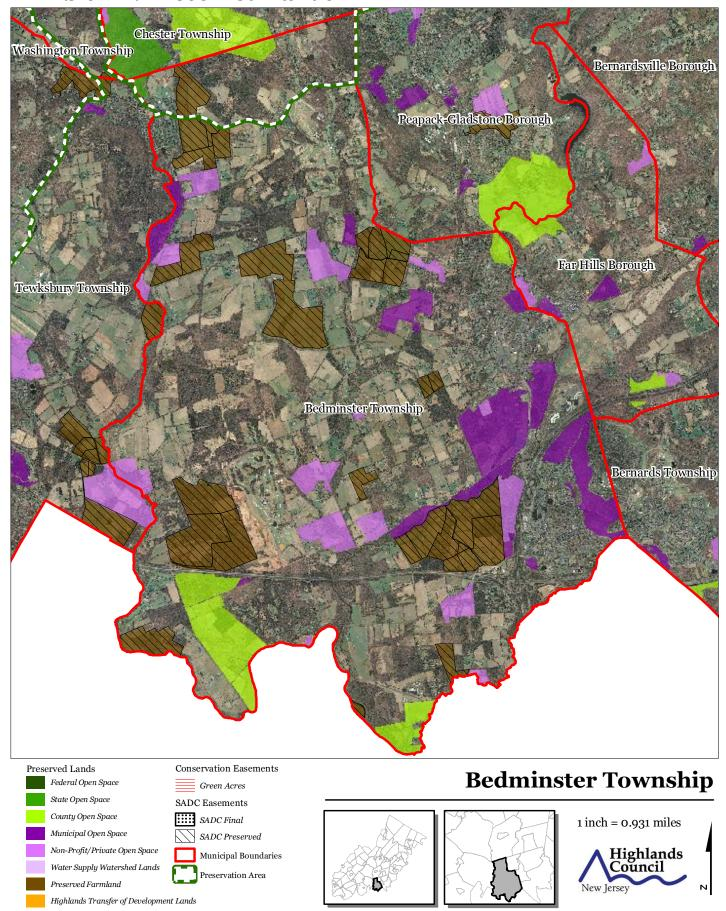
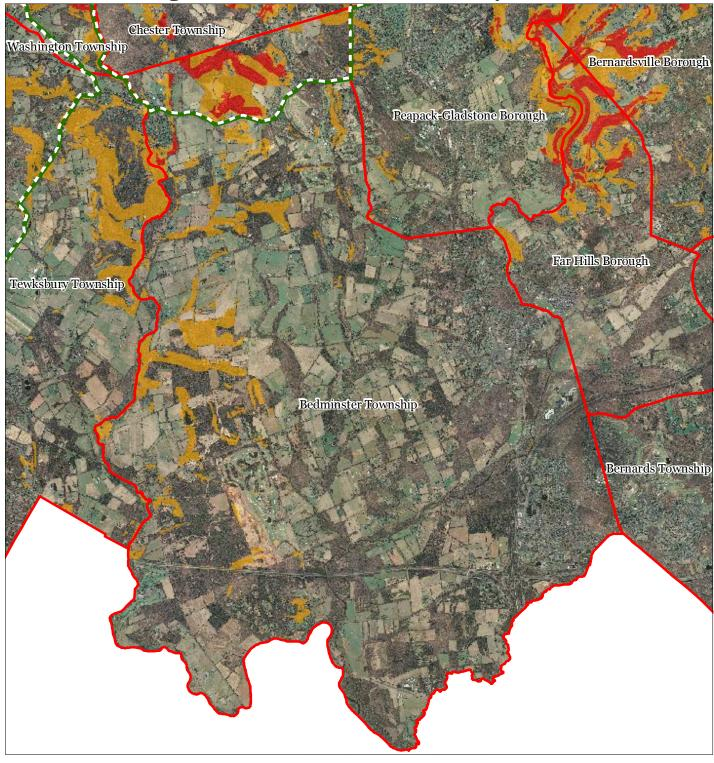


Exhibit BB: Highlands Conservation Priority Areas





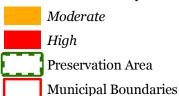
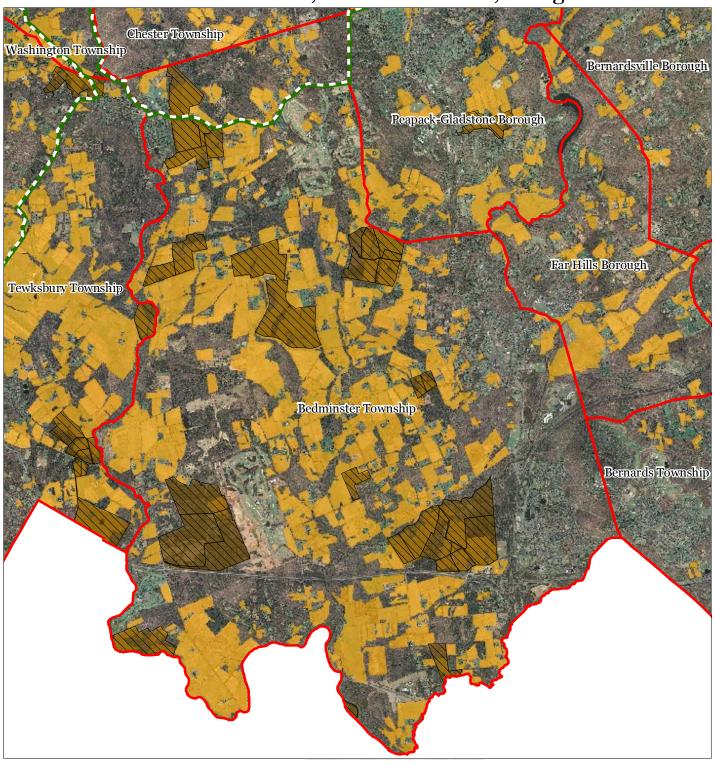




Exhibit DD: Preserved Farms, SADC Easements, All Agricultural Uses



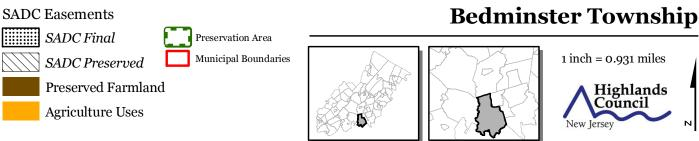
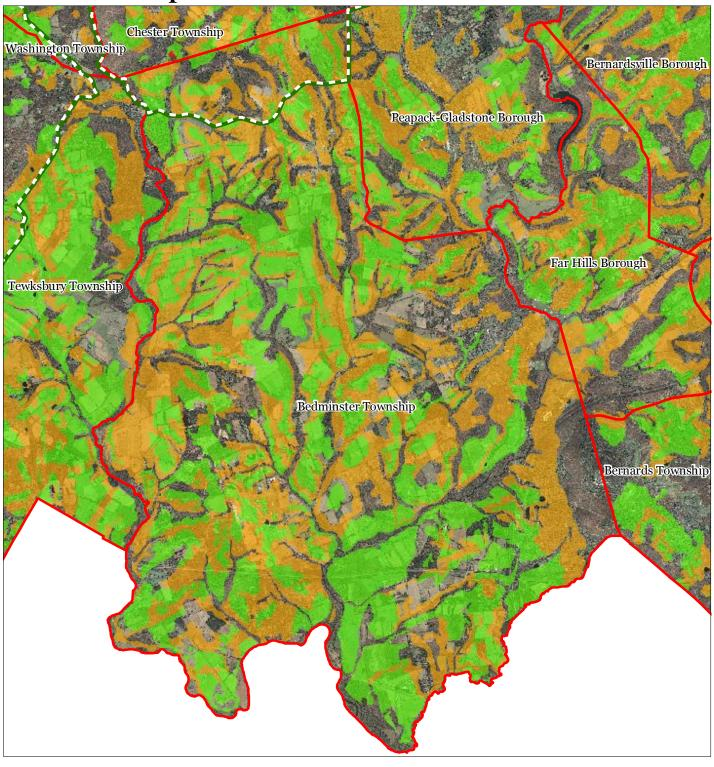


Exhibit EE: Important Farmland Soils

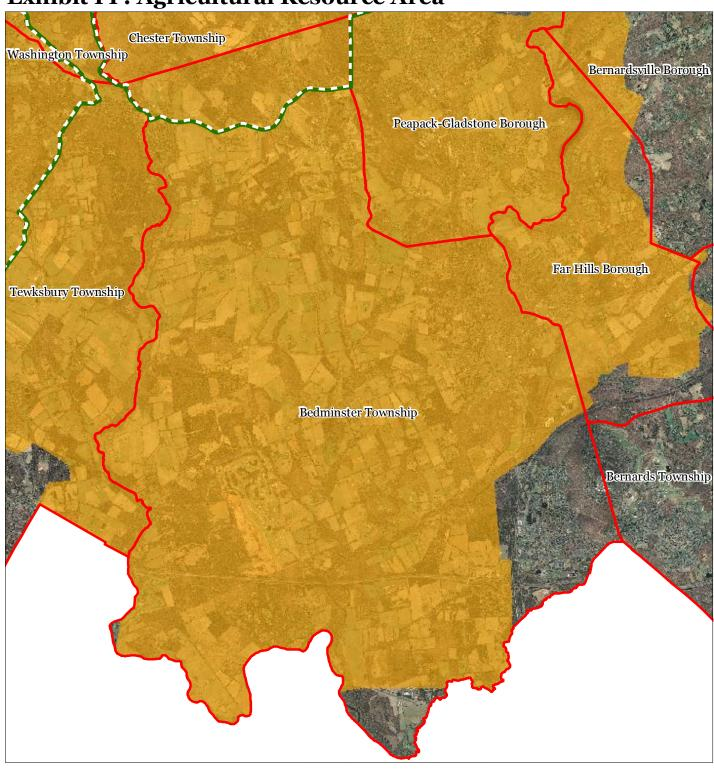


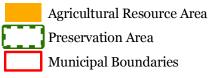
Important Farmland Soils Prime Farmland Farmland of Local Importance Farmland of Statewide Importance Farmland of Unique Importance Preservation Area Municipal Boundaries





Exhibit FF: Agricultural Resource Area





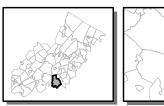
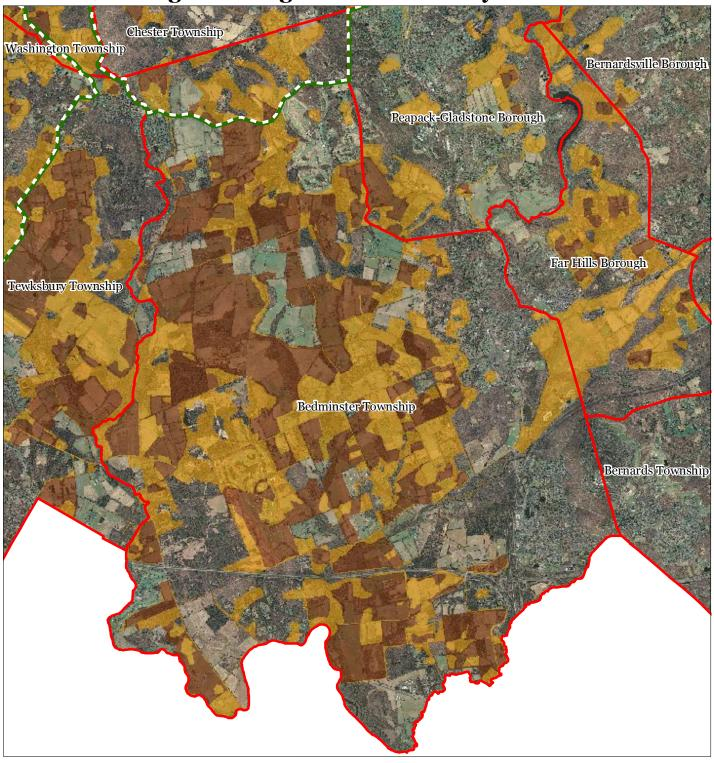






Exhibit GG: Highlands Agricultural Priority Area





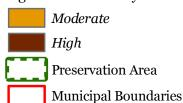




Exhibit HH: Historic, Cultural, and Archaeological Resources Inventory

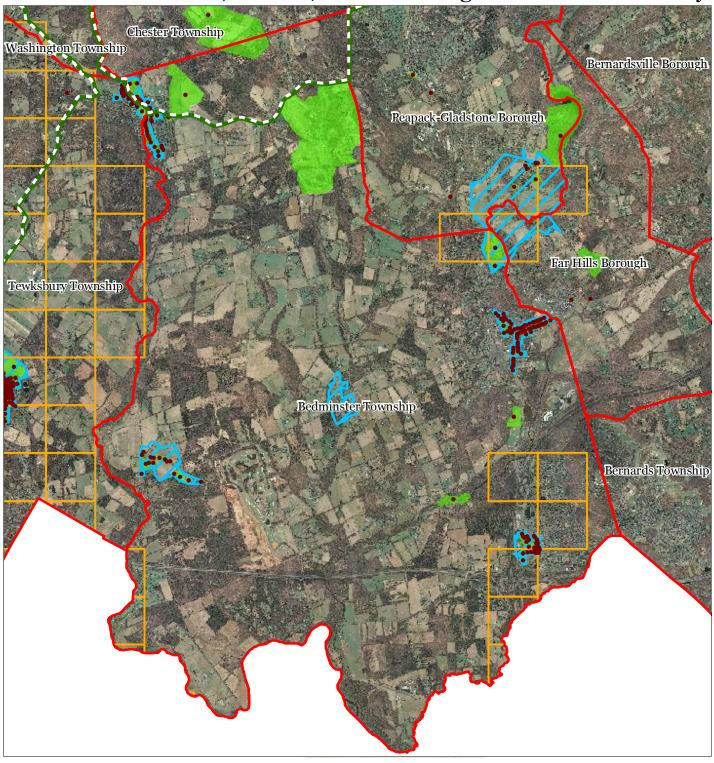
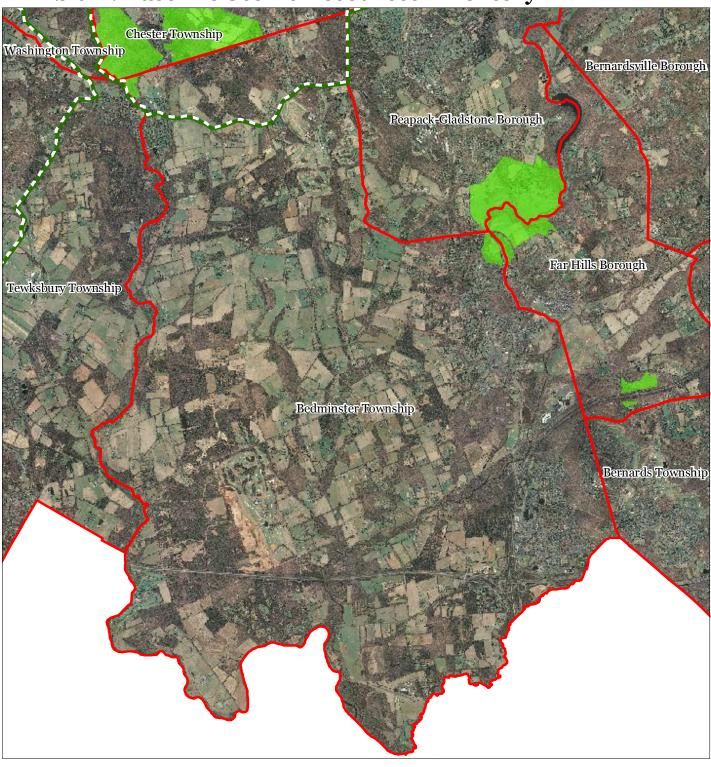








Exhibit II: Baseline Scenic Resources Inventory



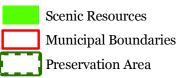






Exhibit JJ: SDRP Planning Areas

