

MAP PREPARED BY THE NEW JERSEY HIGHLANDS COUNCIL, MAY 25, 2016





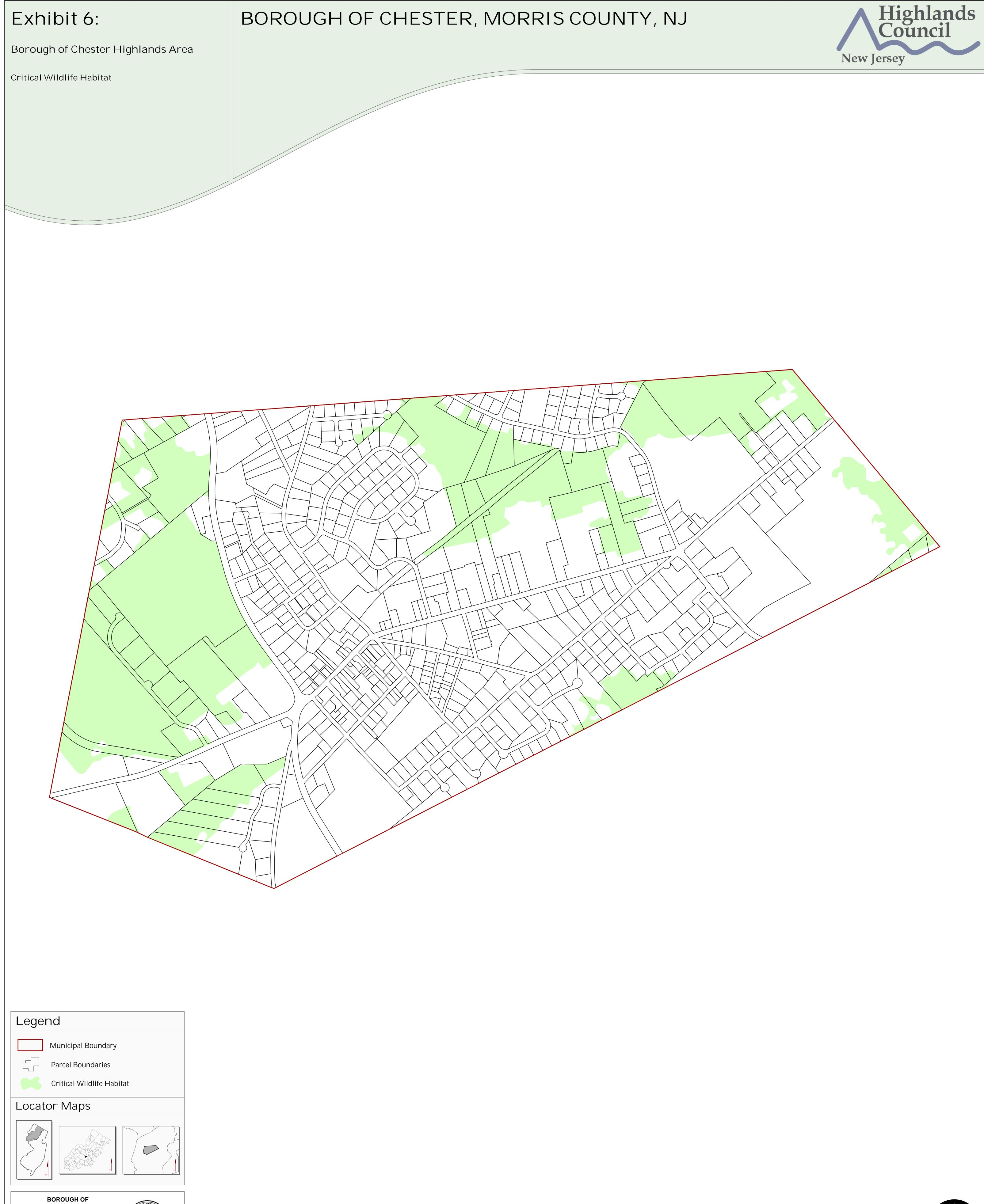
CHESTER

MORRIS COUNTY, N.J.

MAP PREPARED BY THE NEW JERSEY HIGHLANDS COUNCIL, MAY 25, 2016



10,000 — Feet



CHESTER

MORRIS COUNTY, N.J.

MAP PREPARED BY THE NEW JERSEY HIGHLANDS COUNCIL, MAY 25, 2016



10,000 — Feet

## Exhibit 7: BOROUGH OF CHESTER, HUNTERDON COUNTY, NJ

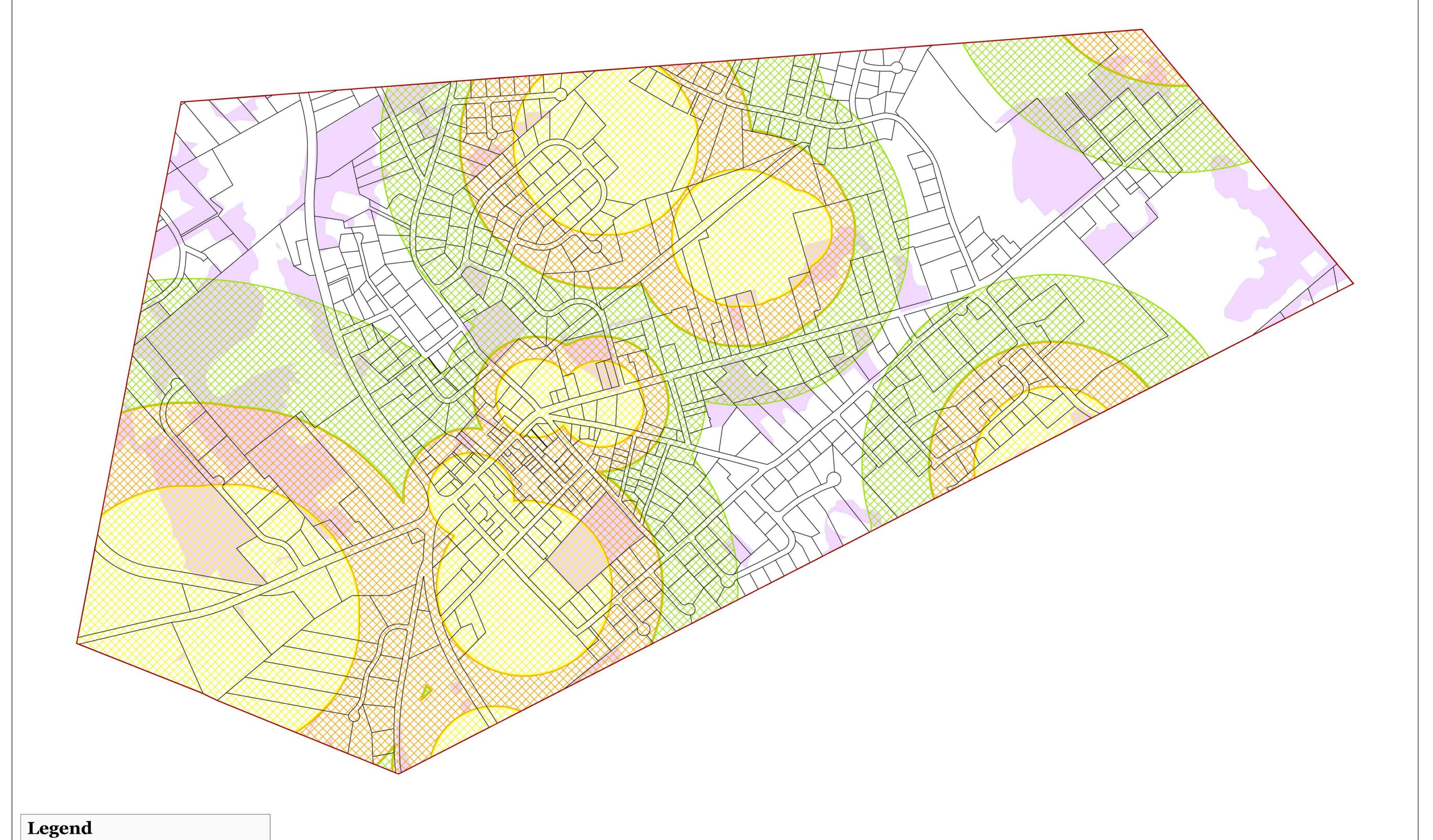


Carbonate Rock Area

Prime Ground Water Recharge Area

Wellhead Protection Areas

**Borough of Chester Highlands Area** 





**Municipal Boundary** 

**Parcel Boundaries** 

Wellhead Protection Areas

(Tier 3) 12-Year

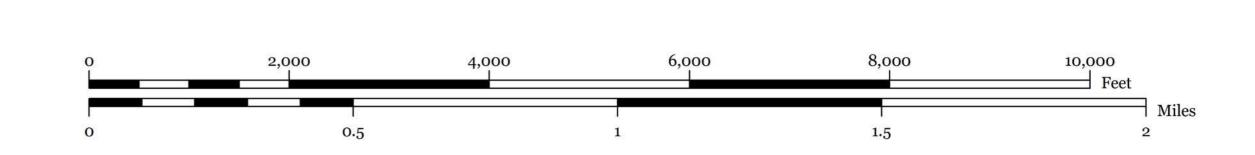
**Locator Maps** 


(Tier 1) 2-Year

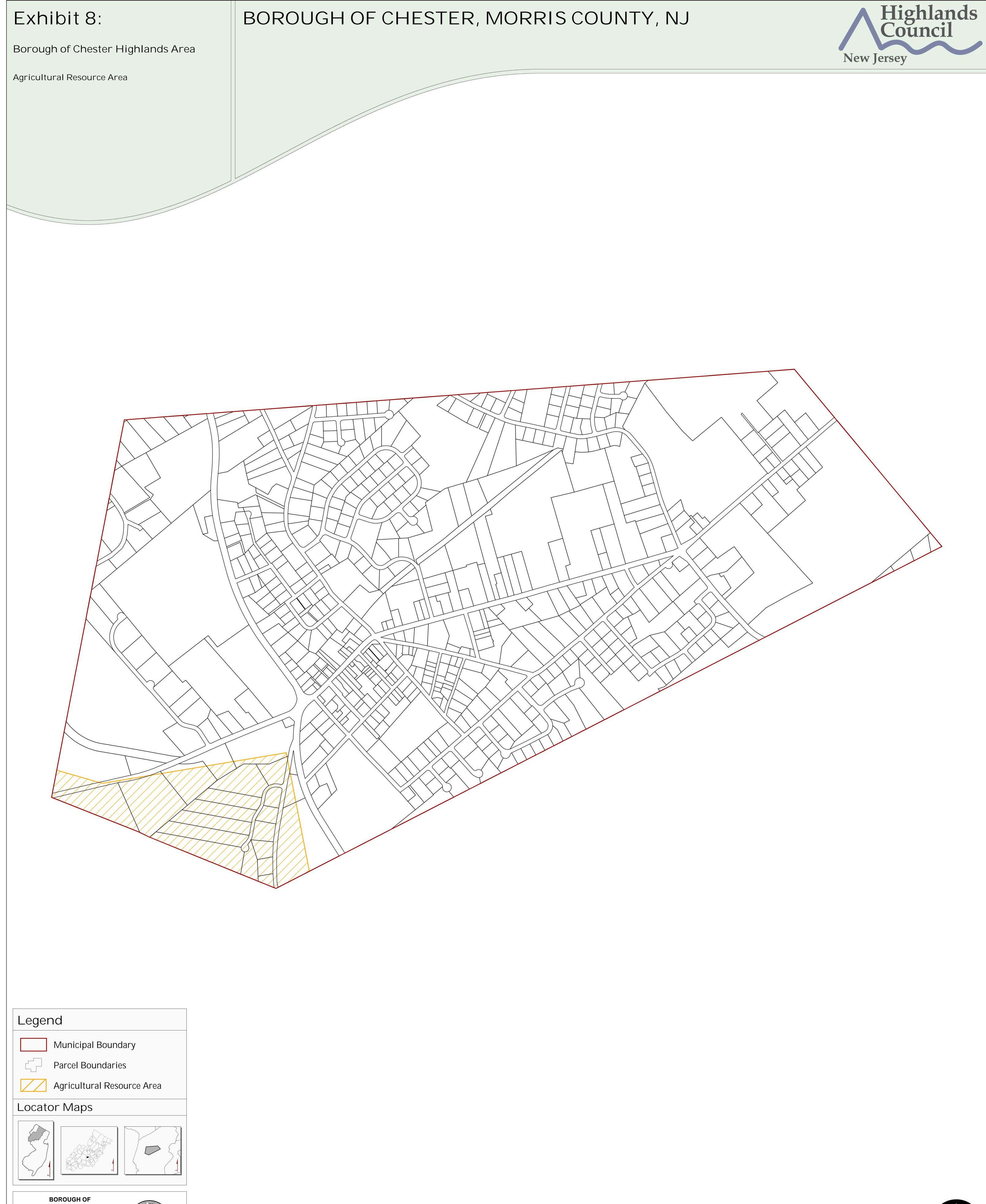
(Tier 2) 5-Year

Carbonate Rock Areas

Prime Ground Water Recharge Areas







CHESTER

MORRIS COUNTY, N.J.

MAP PREPARED BY THE NEW JERSEY HIGHLANDS COUNCIL, MAY 25, 2016



10,000 — Feet

