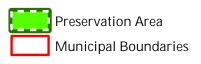
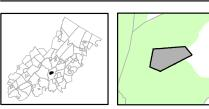
Figure 1: Preservation Area







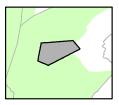




Figure 2: Land Use Capability Map Zones

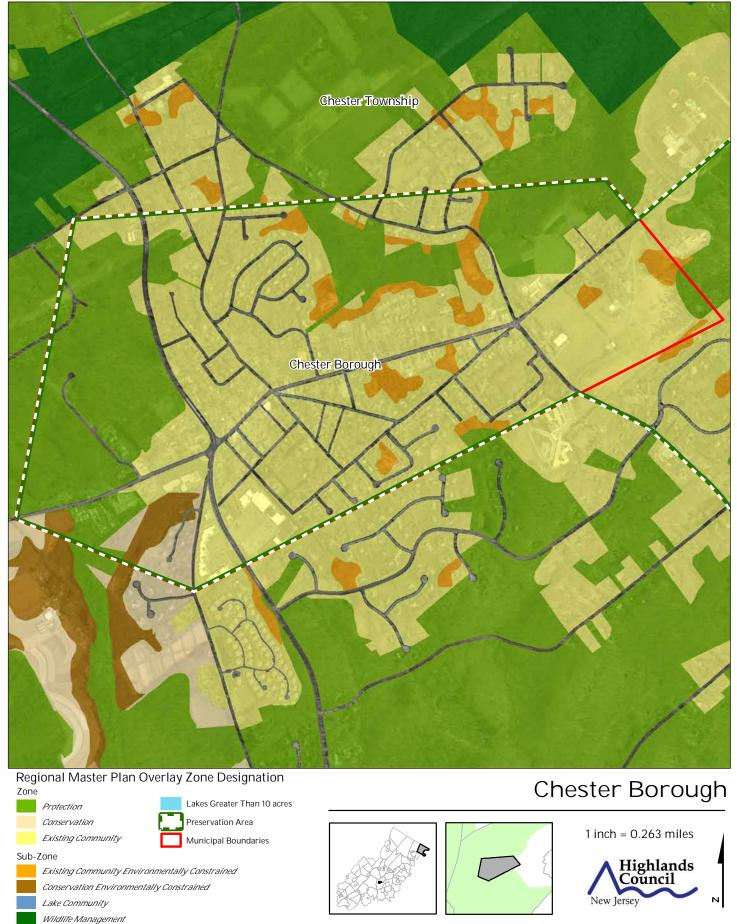


Figure 3: HUC 14 Boundaries

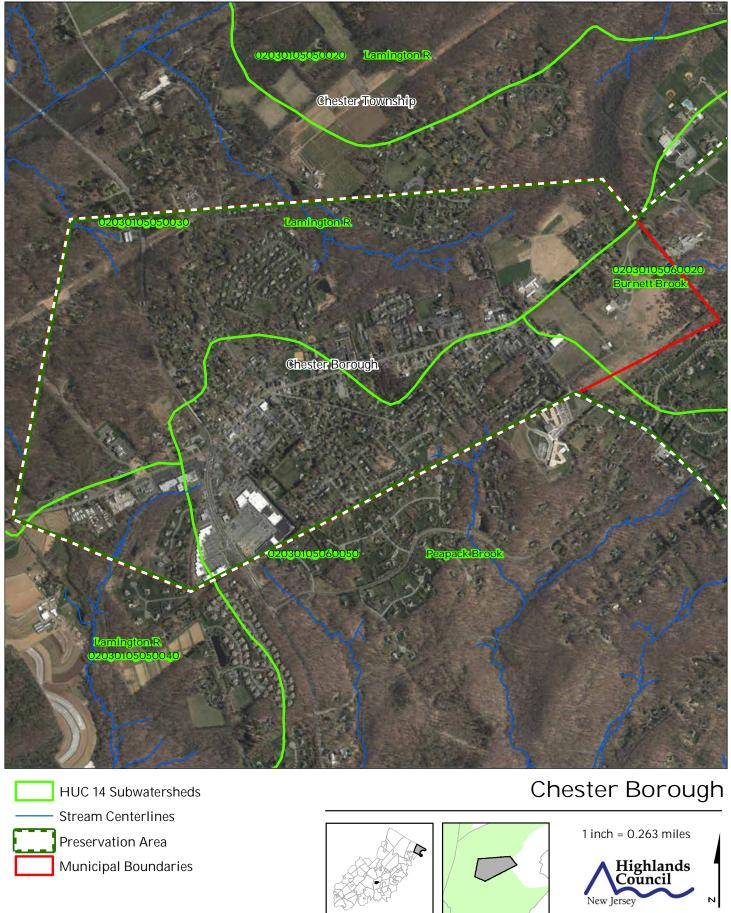
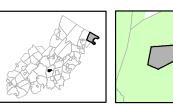


Figure 4: Forest Resource Area







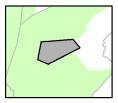




Figure 5: Total Forest Area





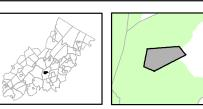
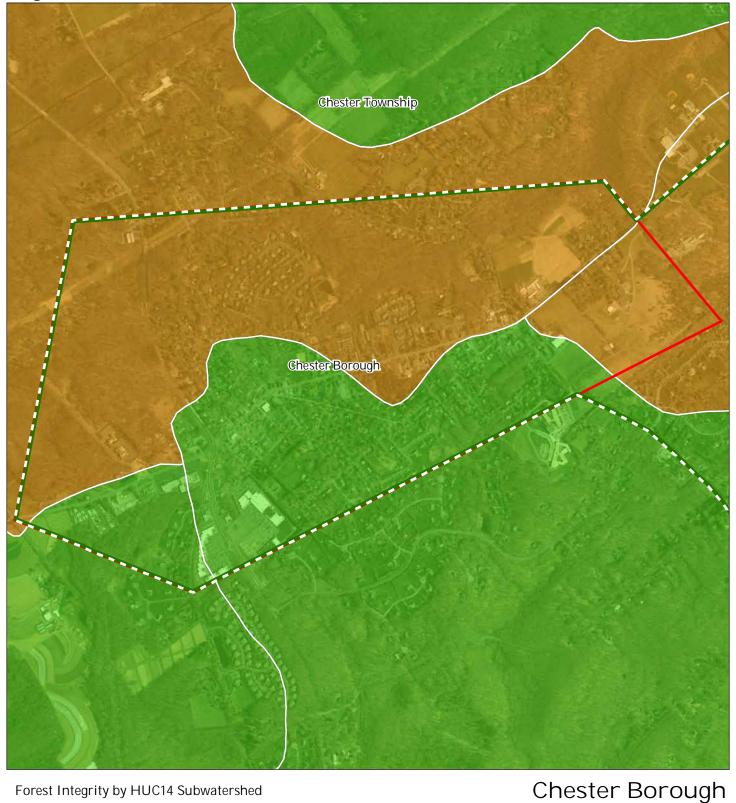




Figure 6: Forest Subwatersheds



Low

Moderate

High

Preservation Area

Municipal Boundaries



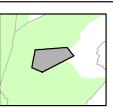




Figure 7: Highlands Open Waters

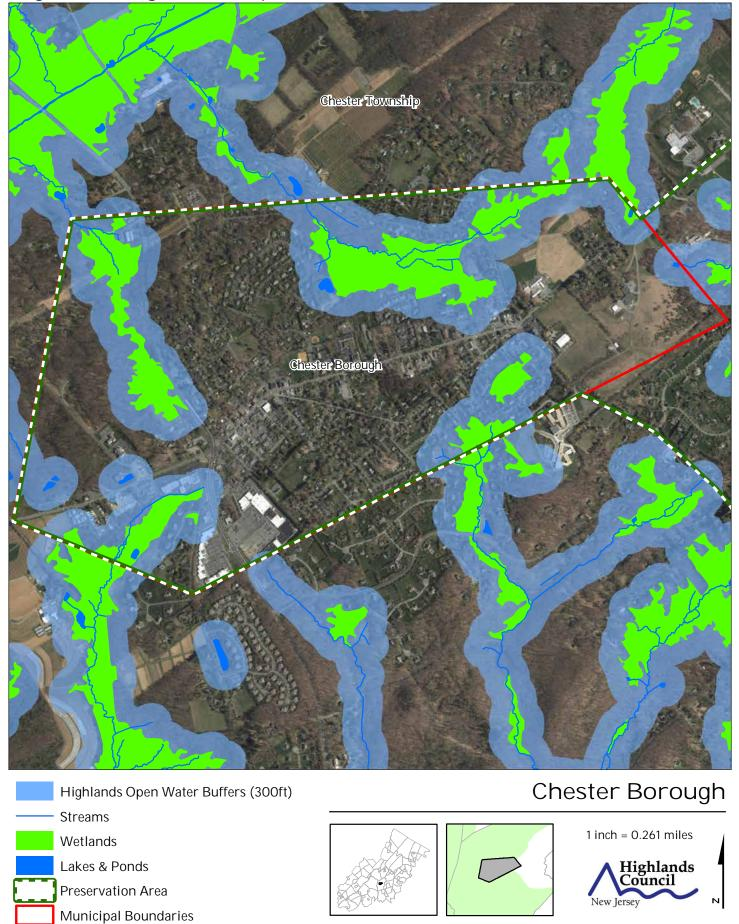


Figure 8: Highlands Riparian Areas







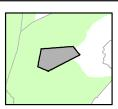
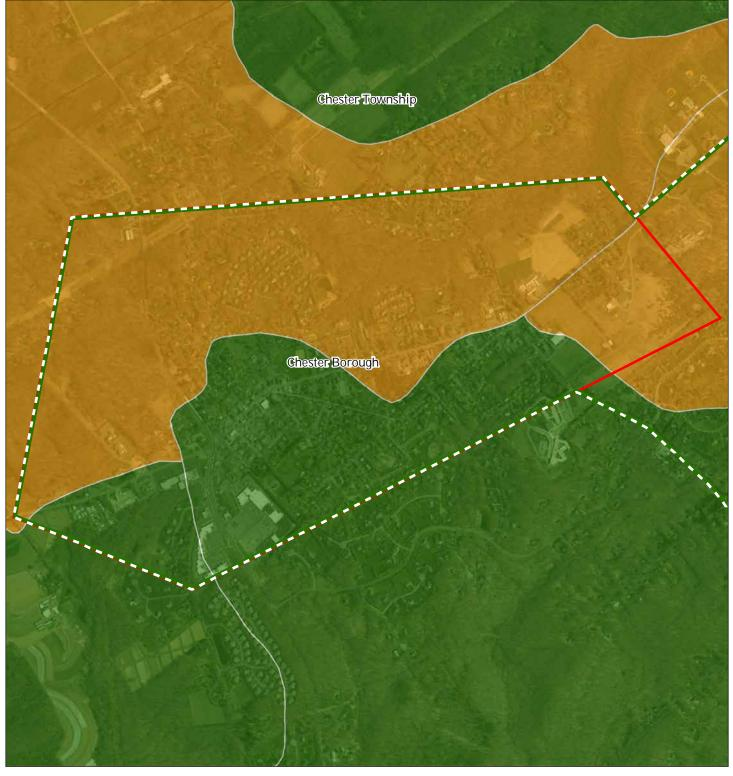




Figure 9: Watershed Values



Watershed Values by HUC14 Subwatershed

Low

Moderate



Chester Borough

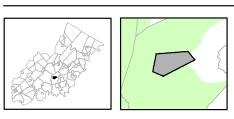
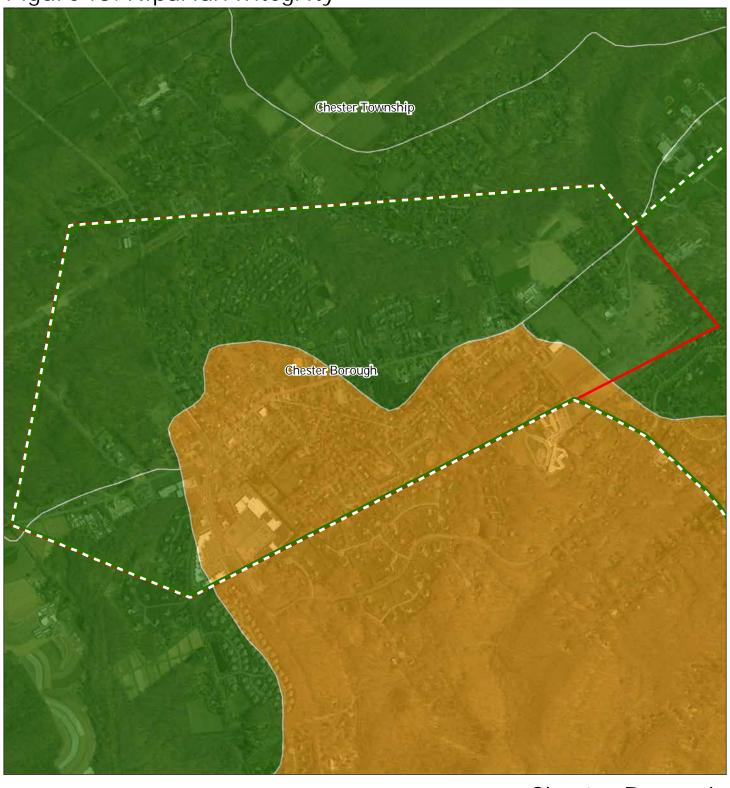




Figure 10: Riparian Integrity



Riparian Integrity by HUC14 Subwatershed



Chester Borough

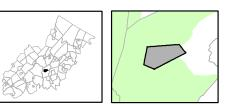
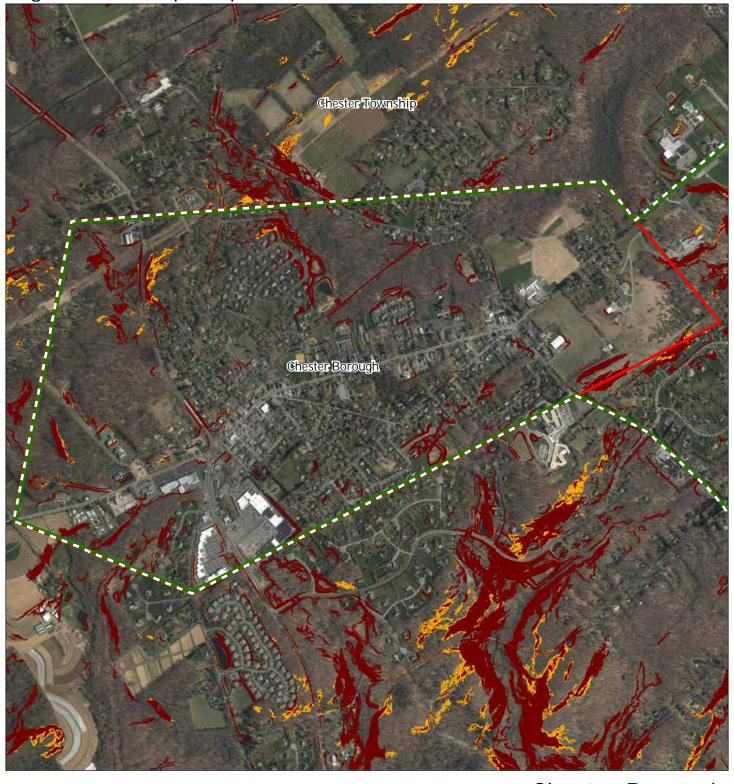




Figure 11: Steep Slope Protection Areas







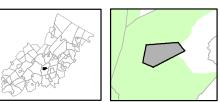




Figure 12: Critical Wildlife Habitat







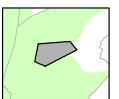


Figure 15: Preserved Lands

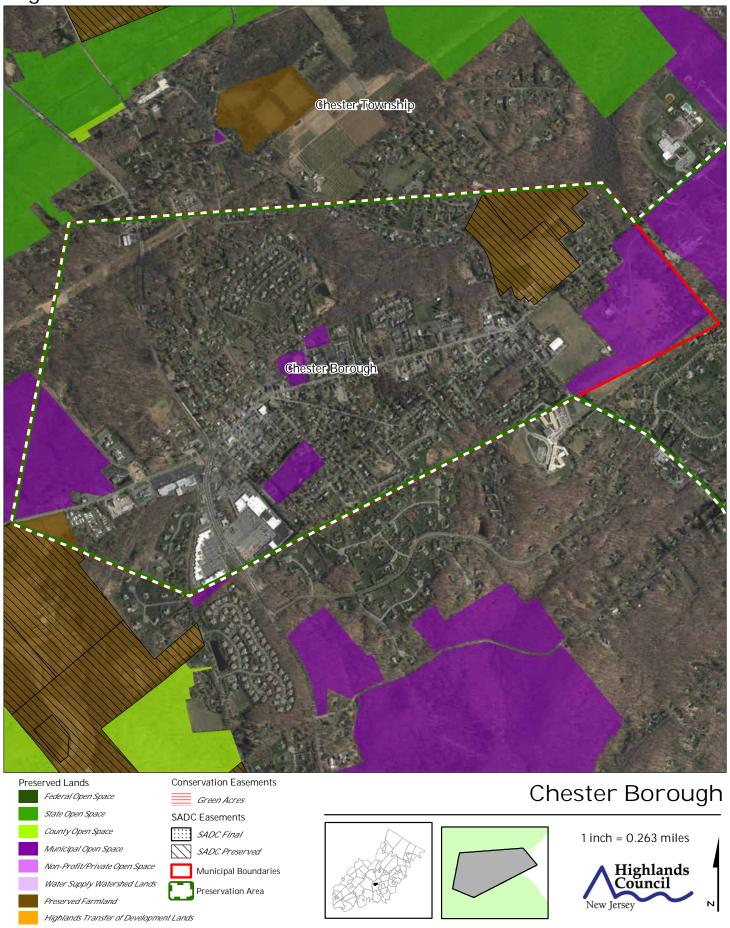


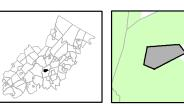
Figure 16: Highlands Conservation Priority Areas







Chester Borough



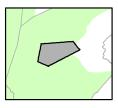




Figure 20: Net Water Availability

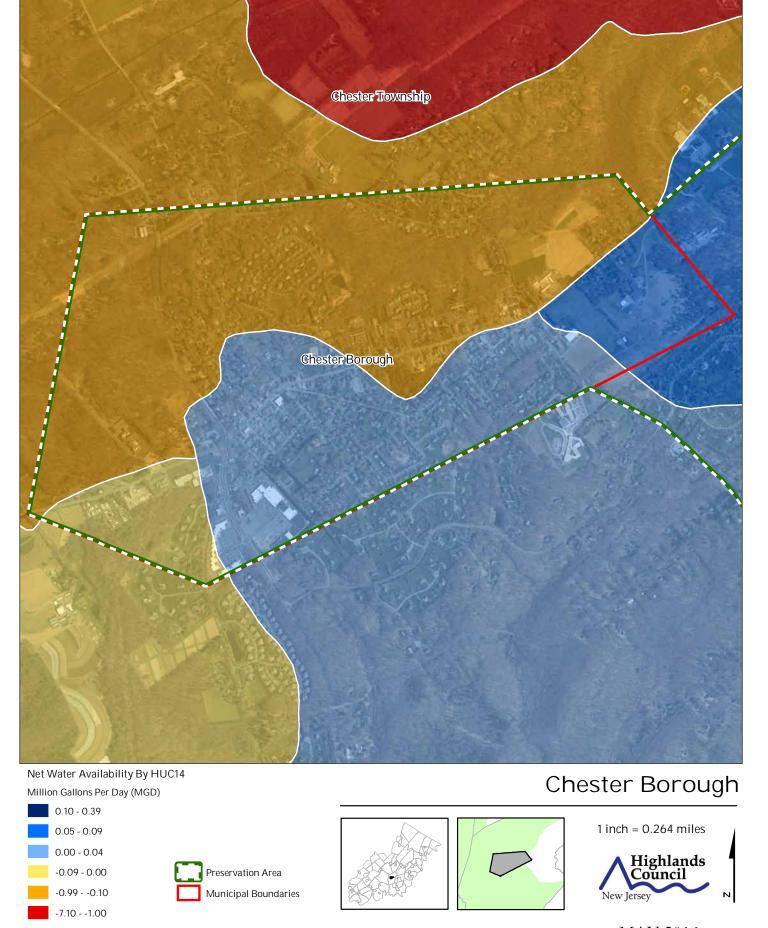
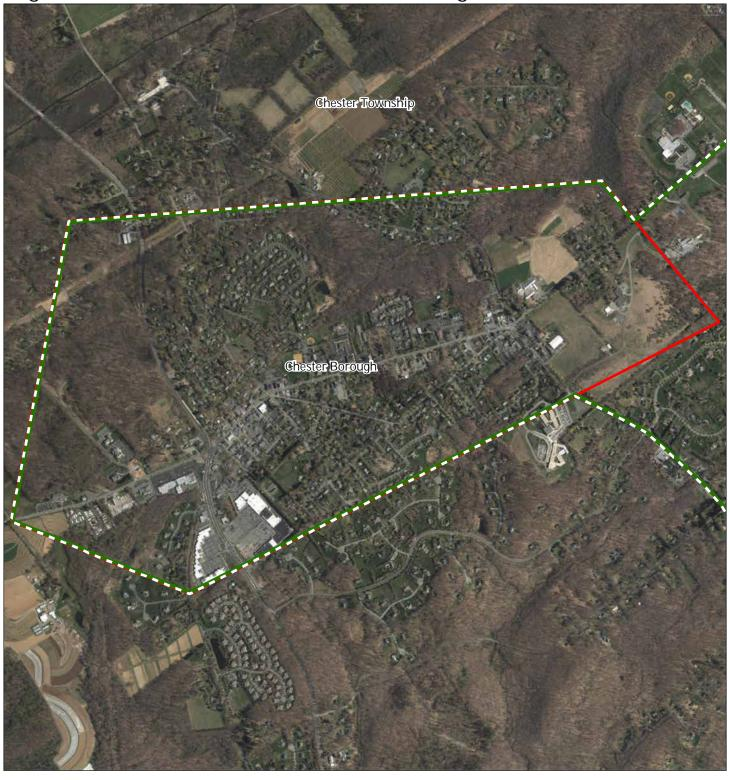
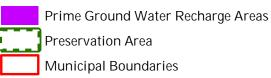


Figure 21: Prime Ground Water Recharge Areas





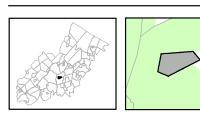
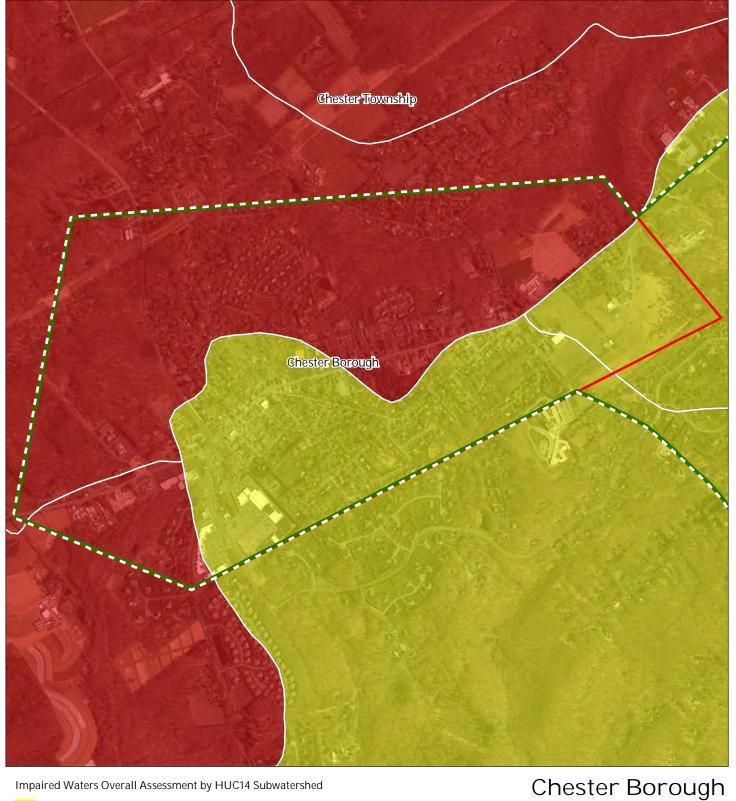




Figure 22: HUC 14s on NJDEP Impaired Waters List



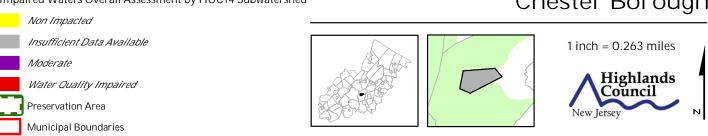
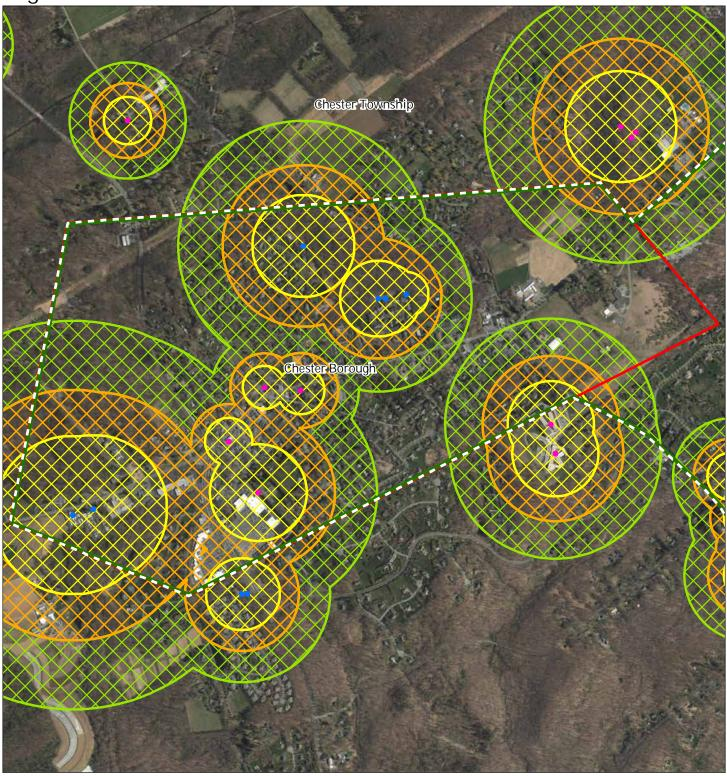


Figure 23: Wellhead Protection Areas



- Public Community Wells
- Public Non-Community Wells

#### Wellhead Protection Areas

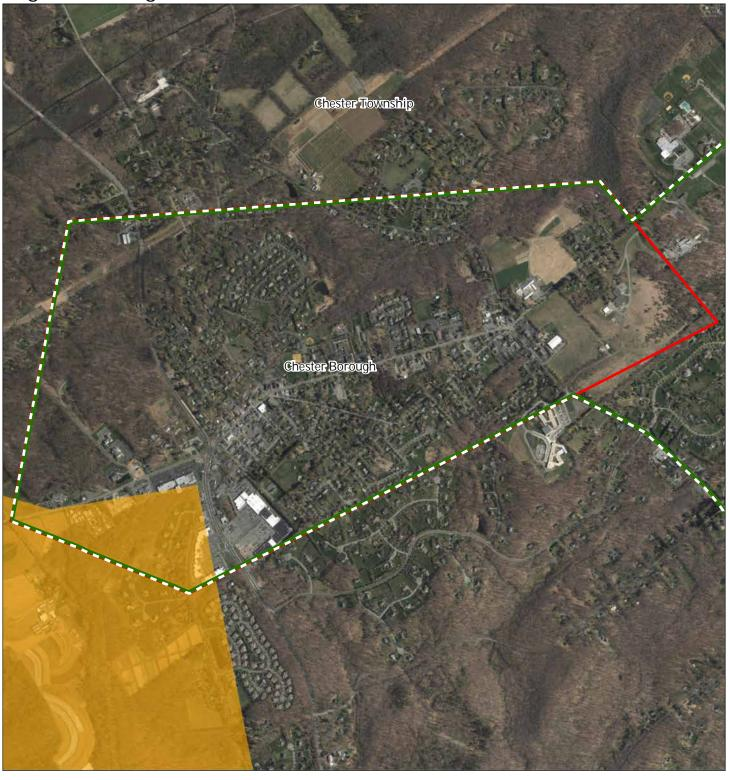


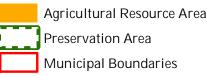


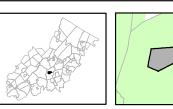
# 1 inch = 0.264 miles



Figure 24: Agricultural Resource Area







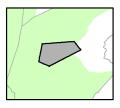




Figure 25: Agricultural Priority Area







Chester Borough

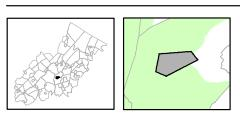




Figure 26: Preserved Farms, SADC Easements, All Agricultural Uses







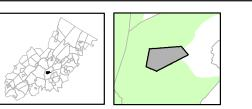


Figure 27: Important Farmland Soils

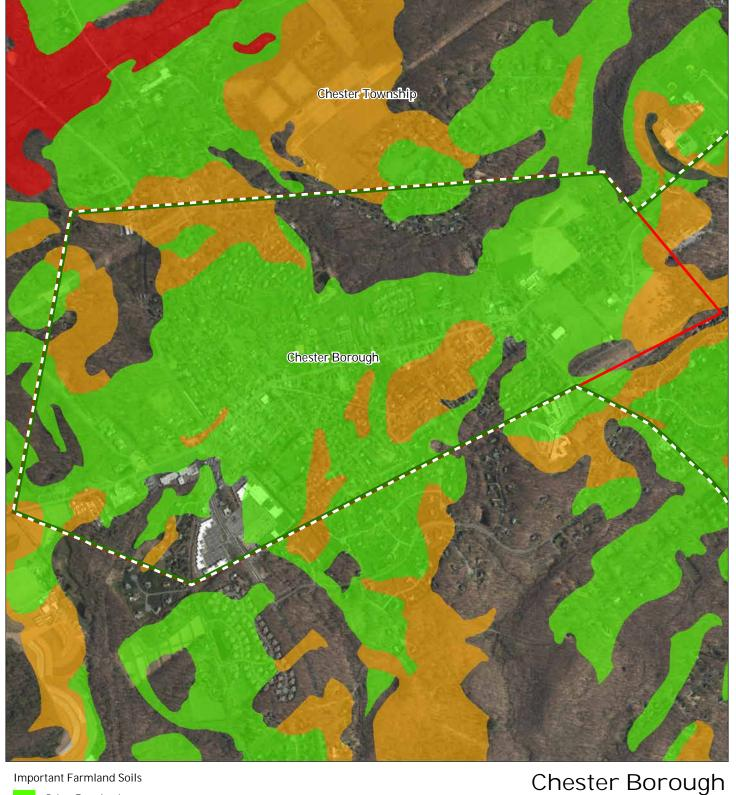




Figure 28: Historic, Cultural, and Archaeological Resources Inventory

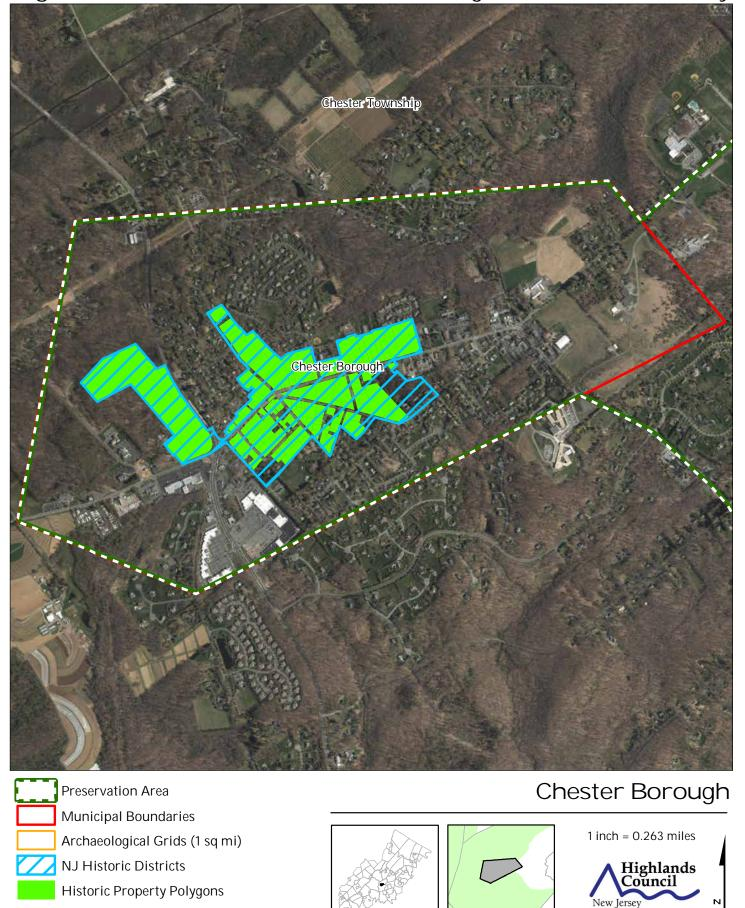
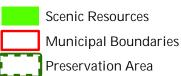
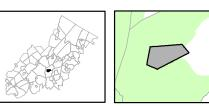


Figure 29: Baseline Scenic Resources Inventory







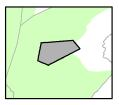
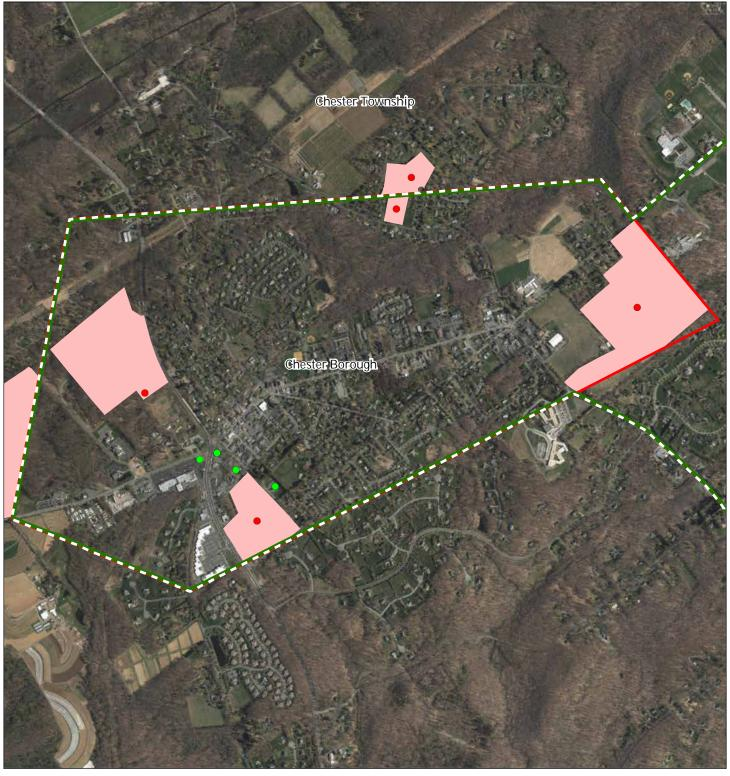


Figure 30: Highlands Contaminated Site Inventory



Highlands Contaminated Site Inventory





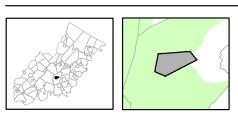




Figure 31: Public Community Water Systems



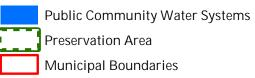
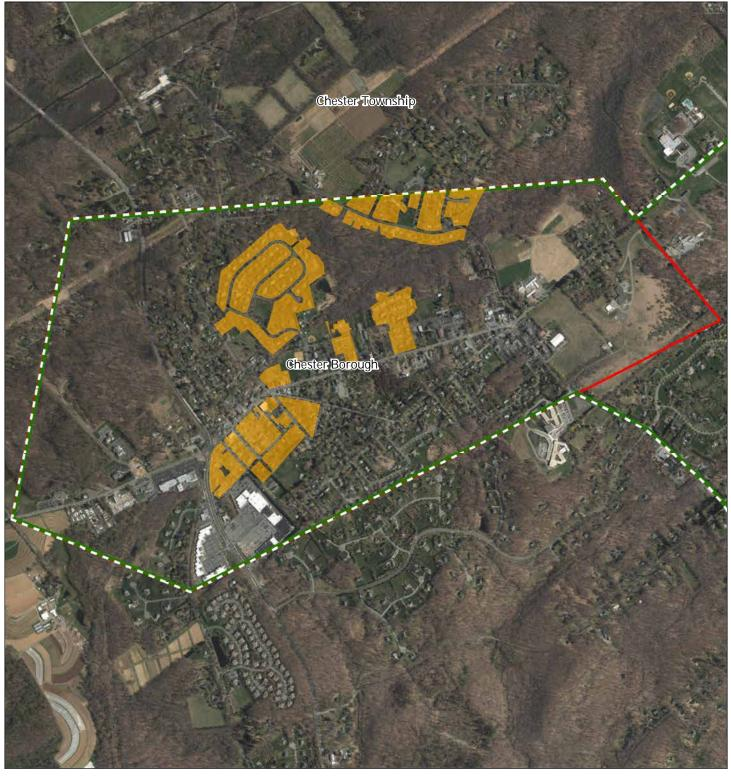






Figure 32: Highlands Domestic Sewerage Facilities



Highlands Domestic Sewerage Facilities



Chester Borough

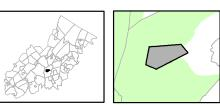




Figure 33: Highlands Roadway Network







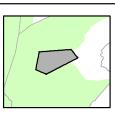




Figure 34: Highlands Transit Network

