Exhibit A: Hckbg\]d'<][\`UbXgDfYgYfj Ul]cb'5fYU



reservation Area Conservation Existing Community Municipal Boundaries Sub-Zone Existing Community Environmentally Constrained Conservation Environmentally Constrained Lake Community Wildlife Management





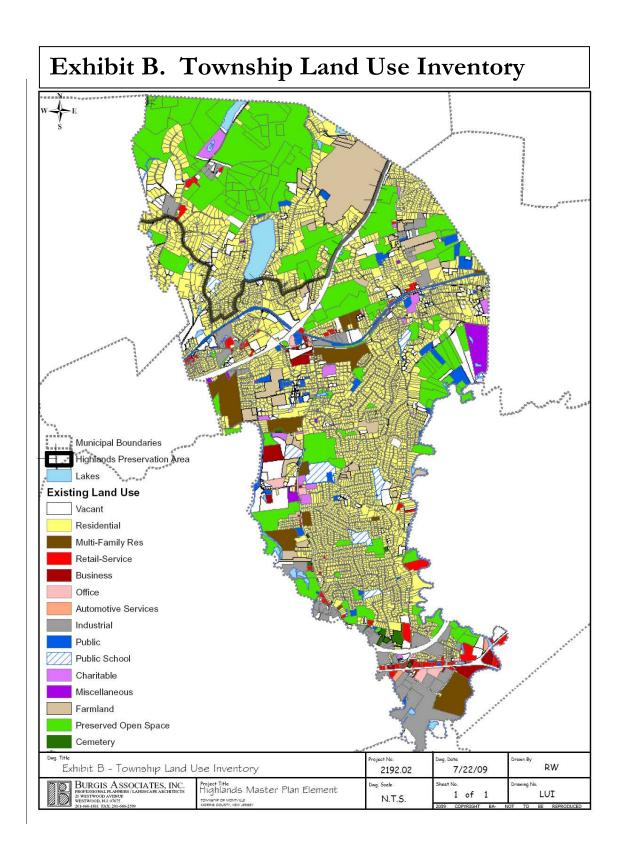
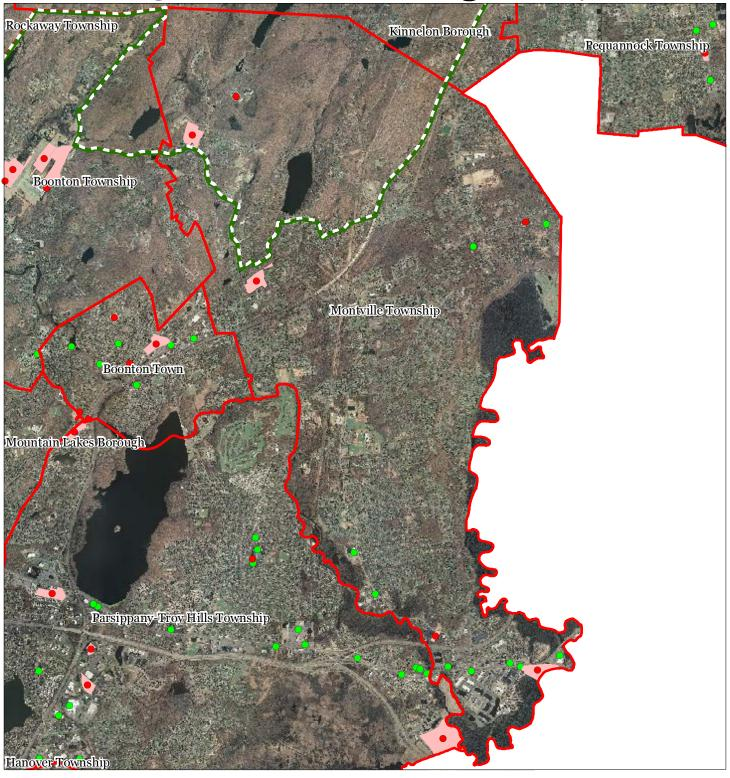
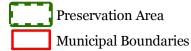


Exhibit C: Highlands Contaminated SitegInventory



Highlands Contaminated SitegInventory

- Tier 1 Sites
- Tier 1 Sites (Polygons)
- Tier 2 Sites



Montville Township





1 inch = 0.943 miles

Highlands
Council

New Jersey

Exhibit D: Forest Resource Area

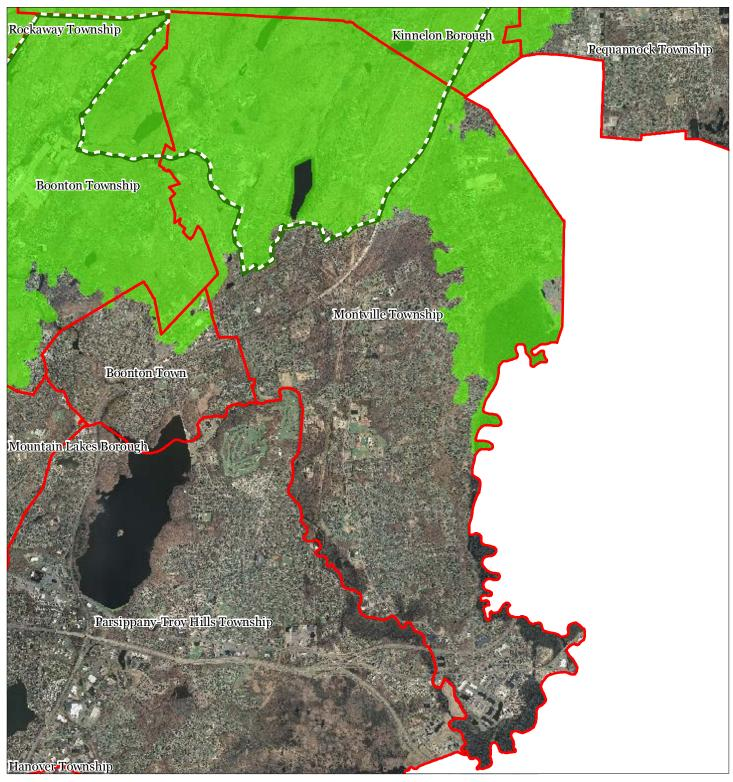
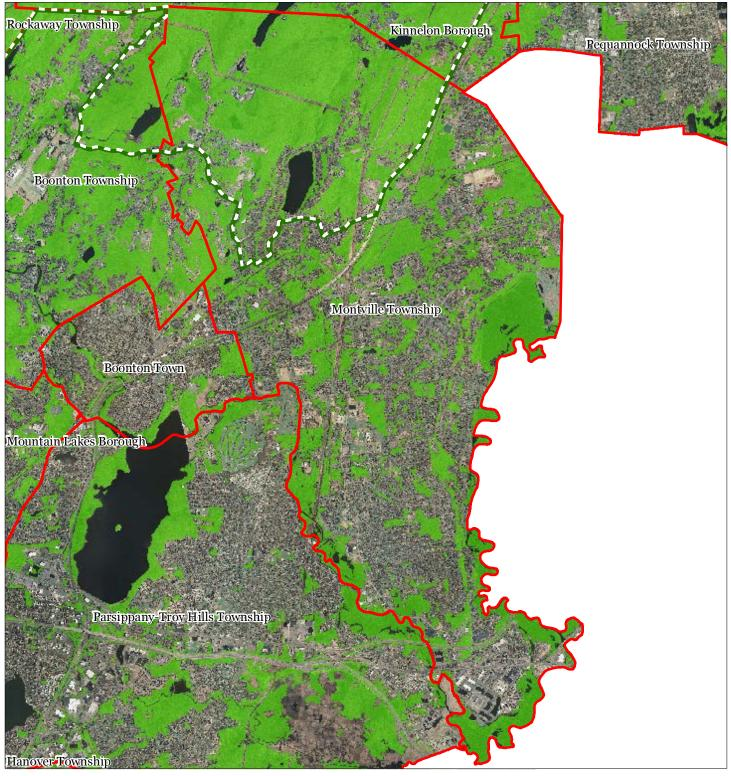






Exhibit E: Total Forest Area



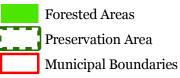






Exhibit F: Forest Subwatersheds

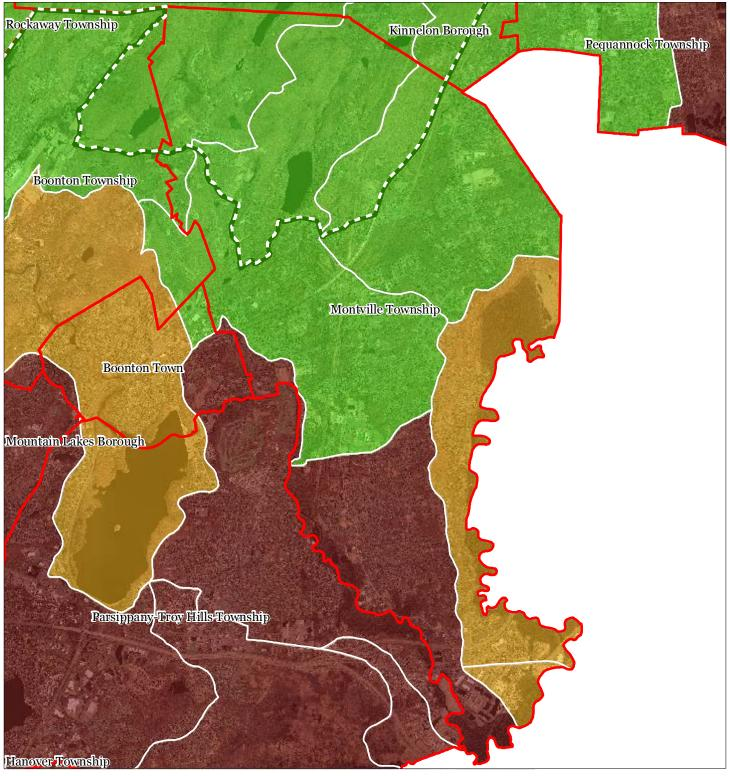


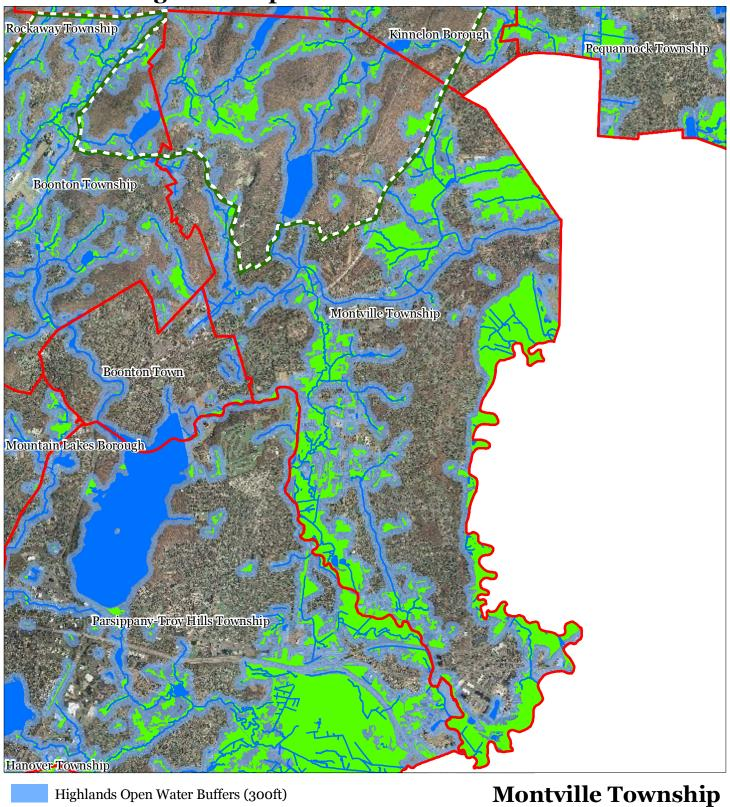








Exhibit G: Highlands Open Waters










Exhibit H: Highlands Riparian Areas

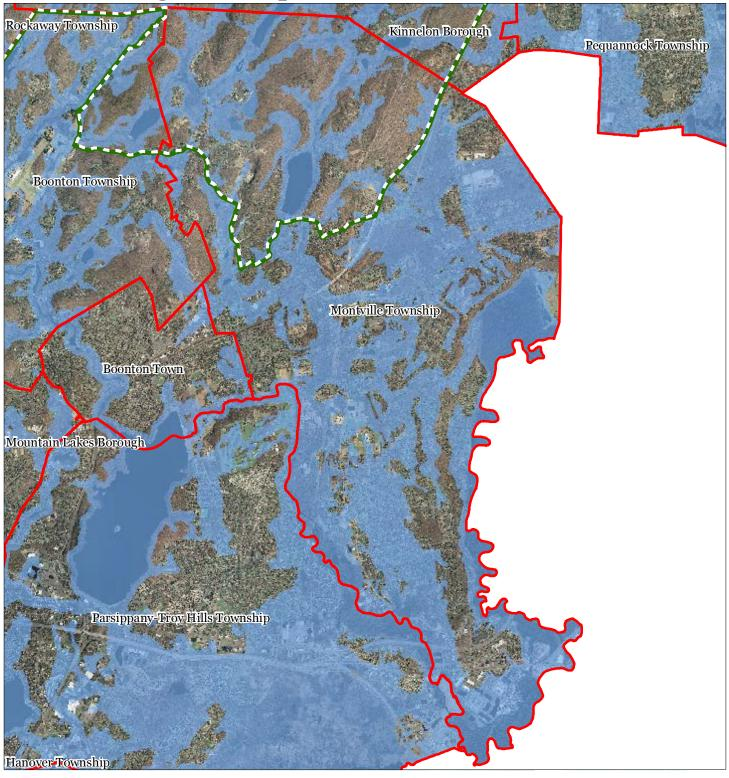
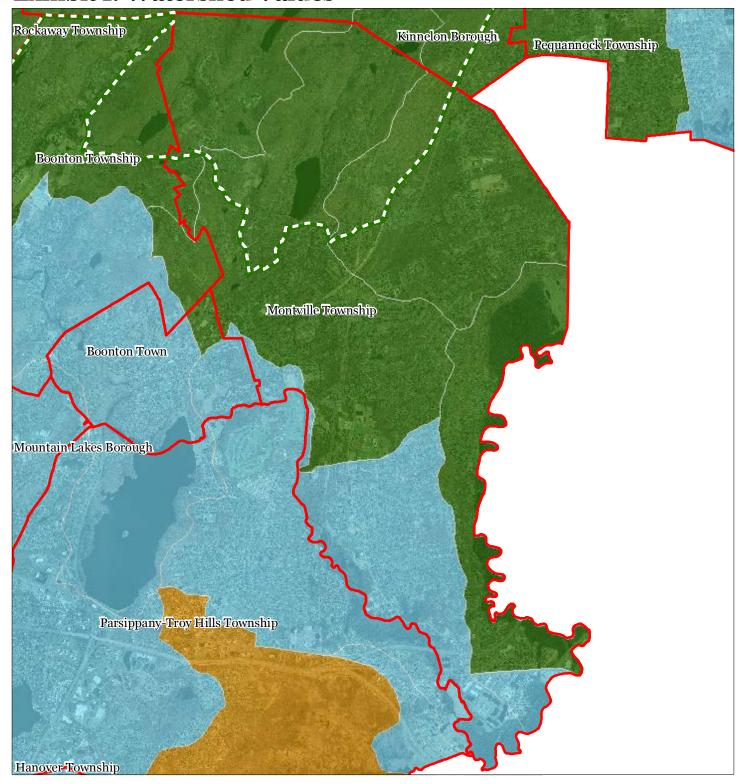








Exhibit I: Watershed Values



Watershed Values by HUC14 Subwatershed



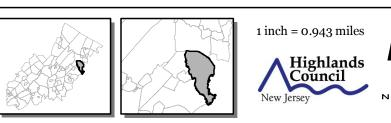
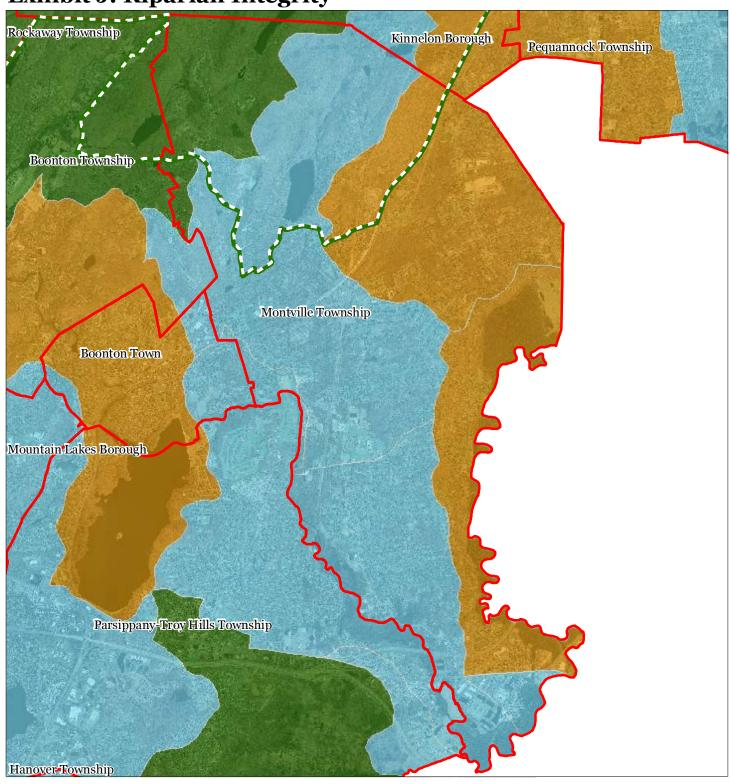


Exhibit J: Riparian Integrity



Riparian Integrity by HUC14 Subwatershed





Exhibit K: Steep Slope Protection Areas

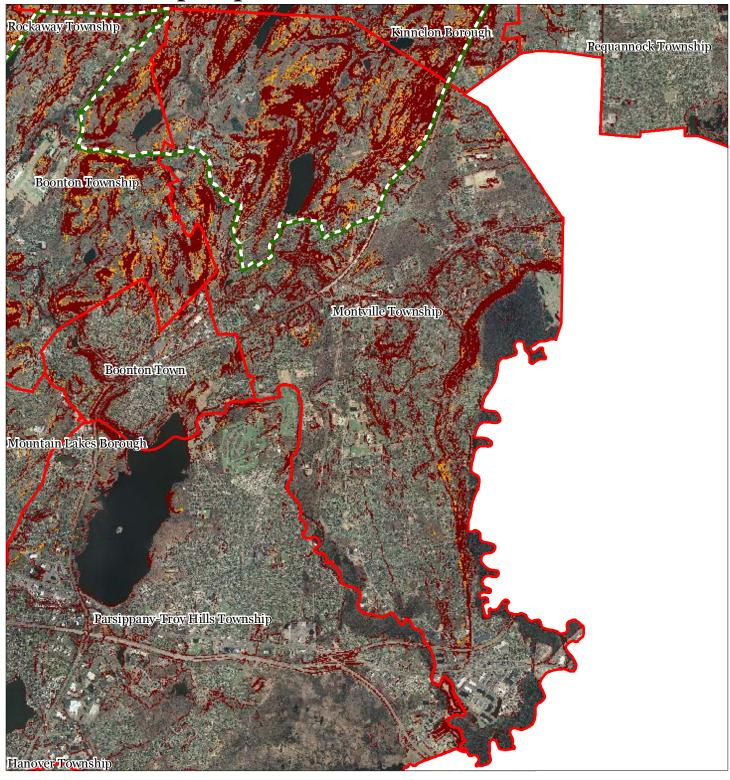






Exhibit L: Critical Wildlife Habitat



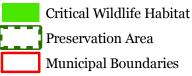
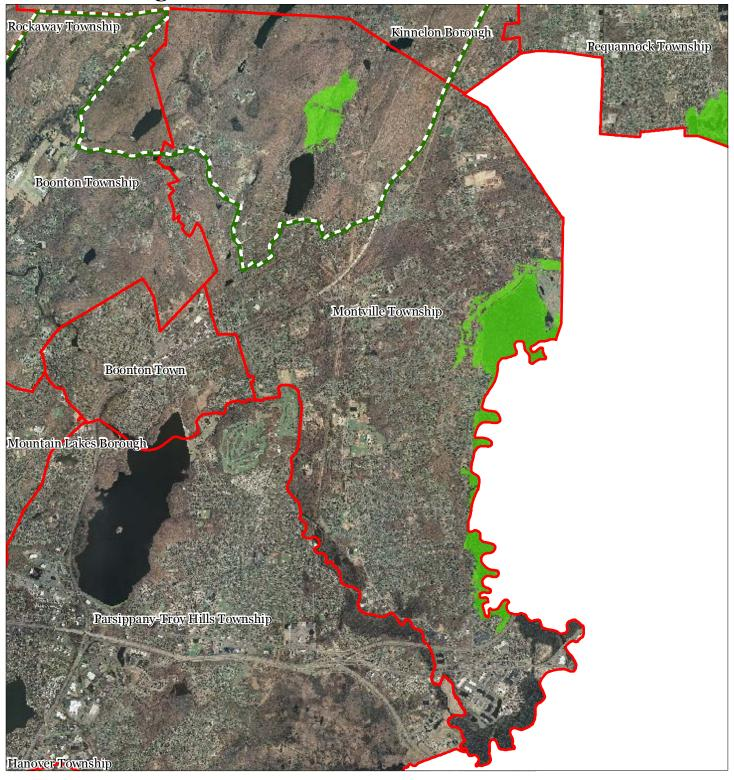






Exhibit M: Significant Natural Areas



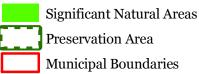
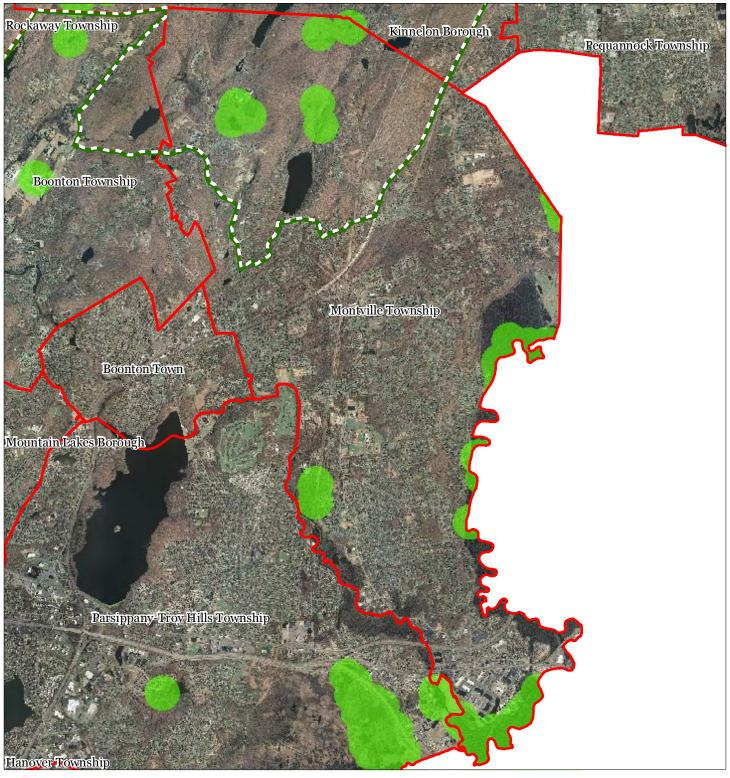






Exhibit N: Vernal Pools



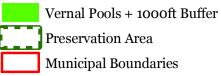
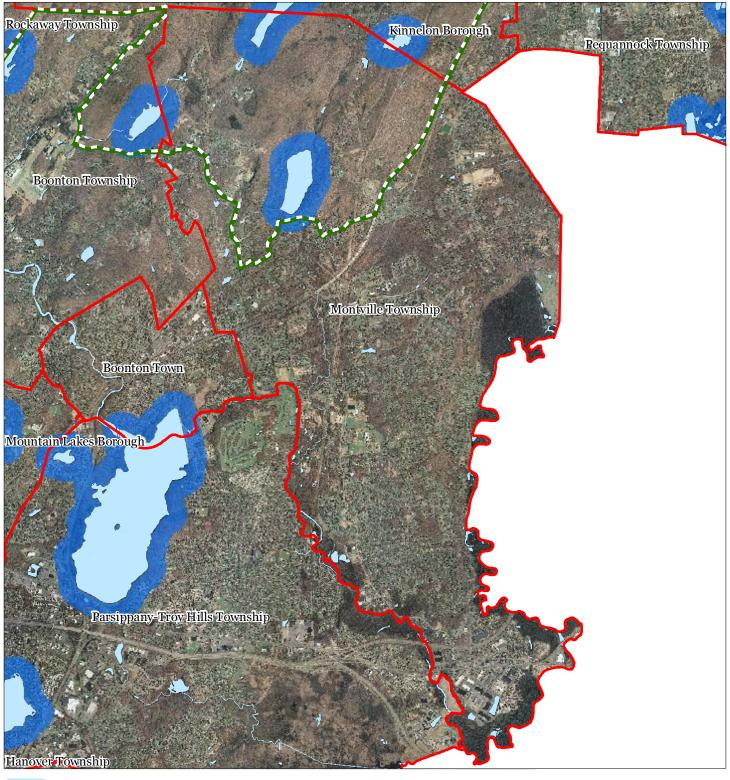






Exhibit O: Lake Management Area



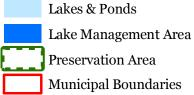
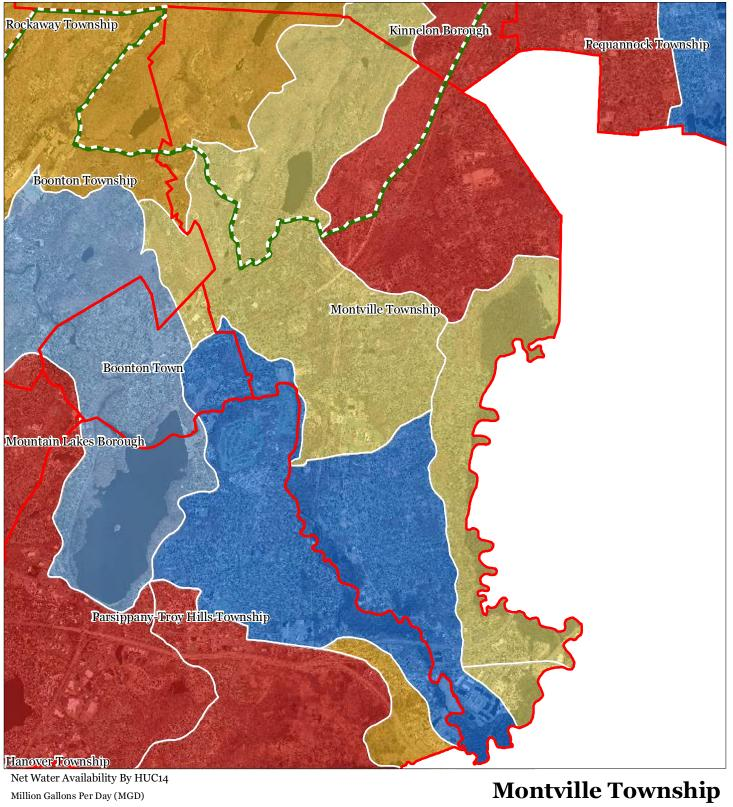






Exhibit P: Net Water Availability



Million Gallons Per Day (MGD)

0.10 - 0.39

0.05 - 0.09

0.00 - 0.04

-0.09 - 0.00

Preservation Area

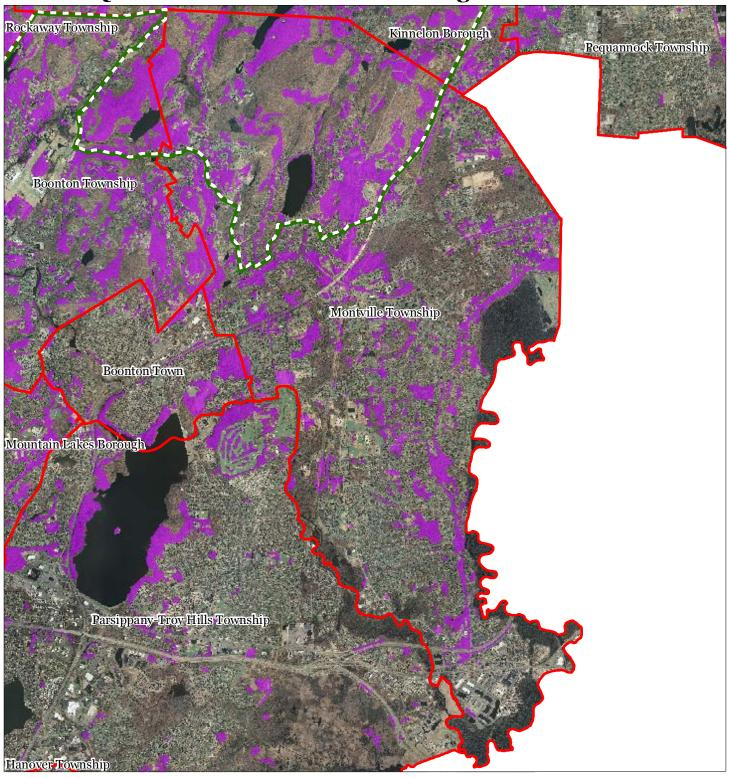
-0.99 - -0.10

Municipal Boundaries

-7.10 - -1.00



Exhibit Q: Prime Ground Water Recharge Areas



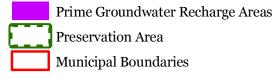
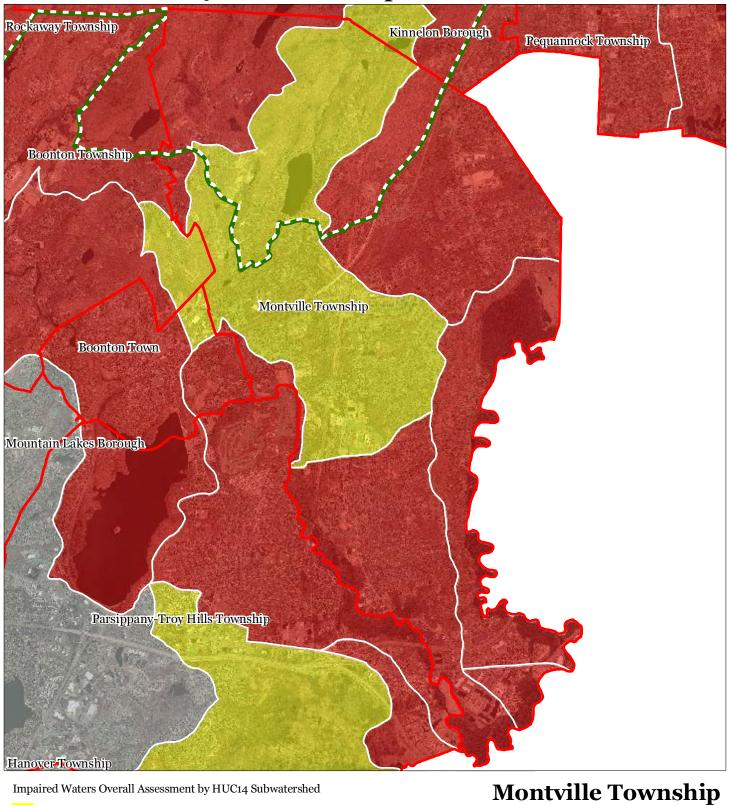
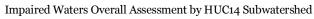






Exhibit R: HUC 14s on NJDEP Impaired Waters List





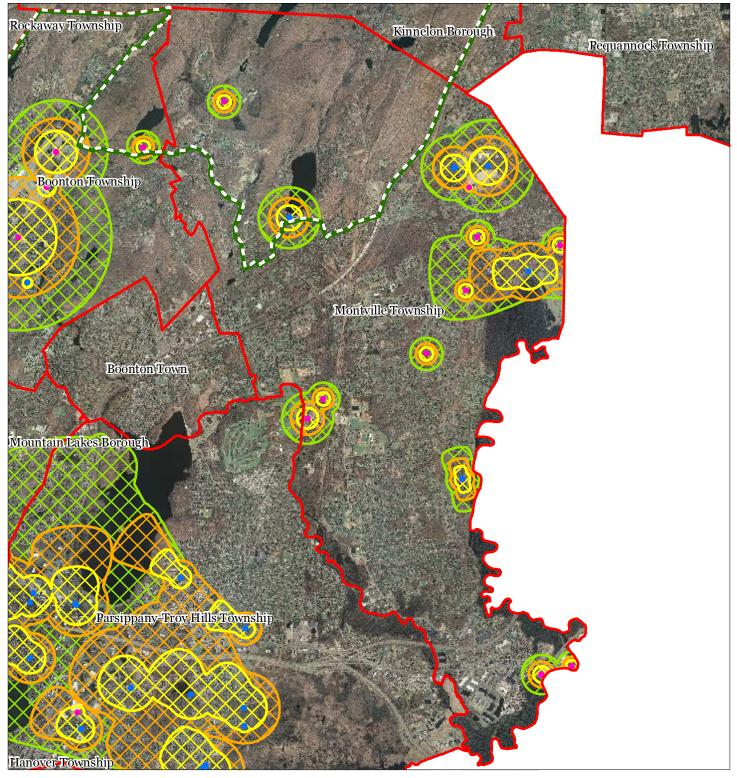
Non Impacted Insufficient Data Available Moderate Water Quality Impaired Preservation Area **Municipal Boundaries**







Exhibit S: Wellhead Protection Areas



- Public Community Wells
- Public Non-Community Wells

Wellhead Protection Areas



2-Year Tier



5-Year Tier



12-Year Tier



Montville Township



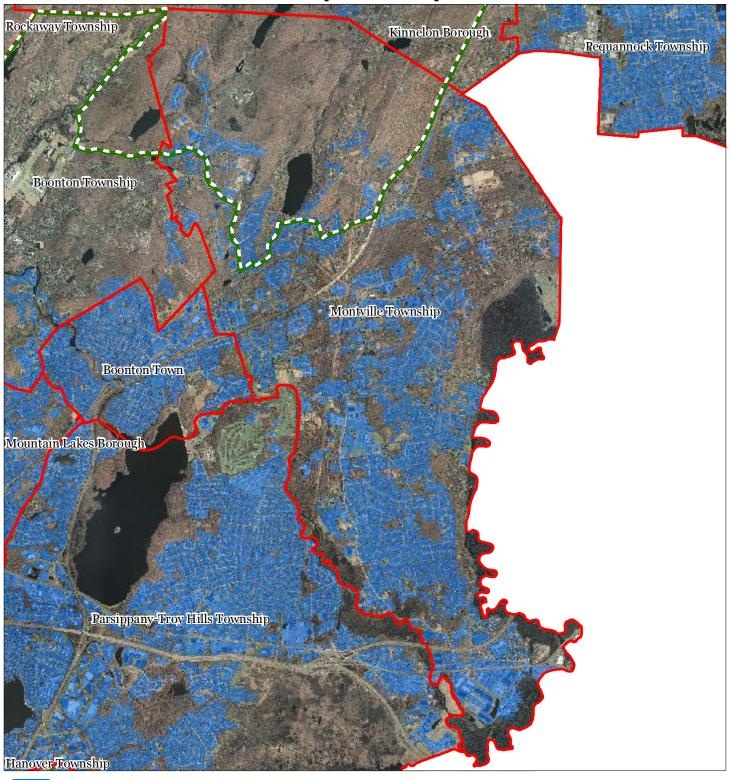


1 inch = 0.942 miles

Highlands
Council

New Jersey

Exhibit T: Public Community Water Systems



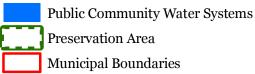
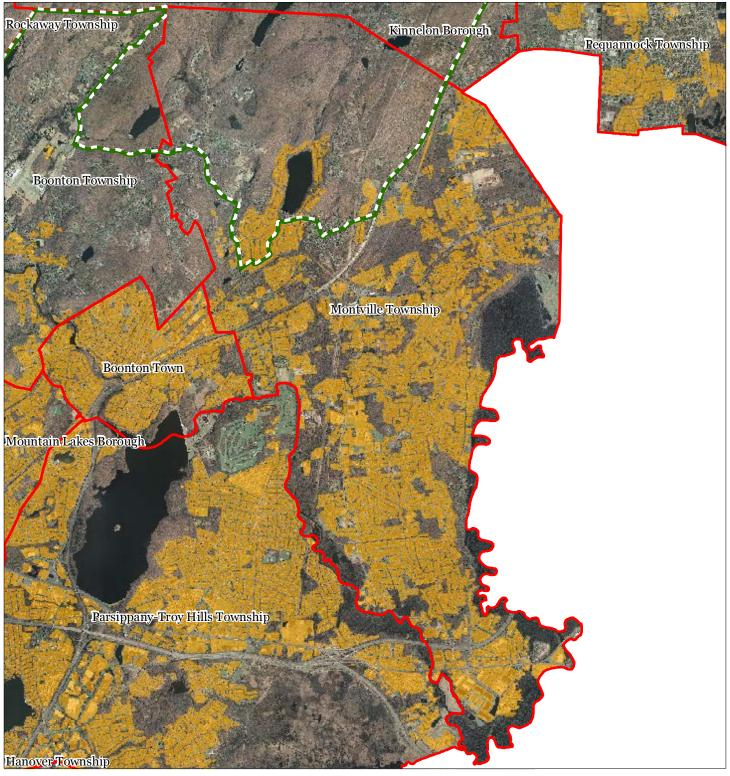






Exhibit U: Highlands Domestic Sewerage Facilities



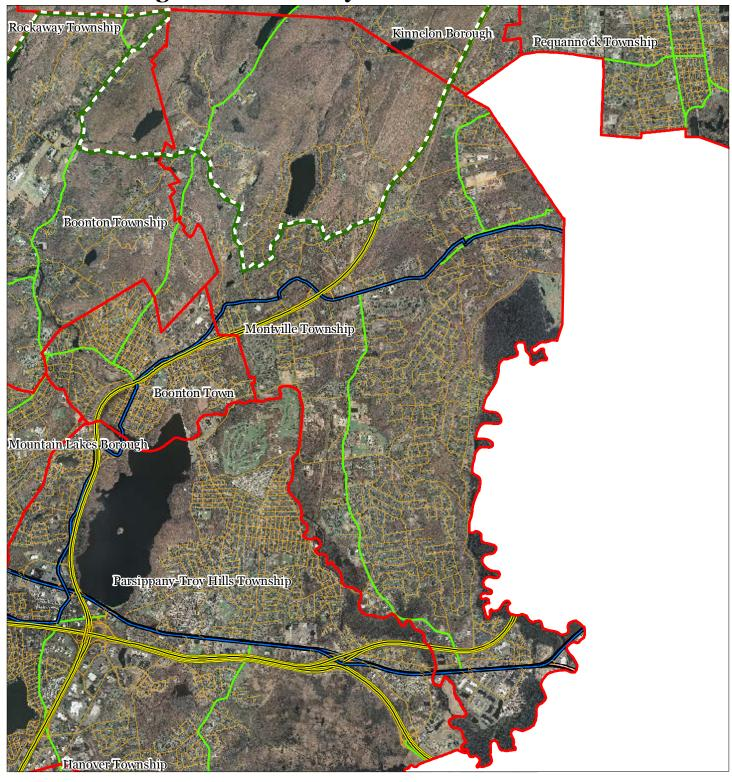
Highlands Domestic Sewerage Facilities

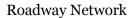






Exhibit V: Highlands Roadway Network





Interstate Highways

— U.S. Routes

State Routes

— County Routes

Local Routes

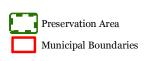






Exhibit W: Highlands Transit Network

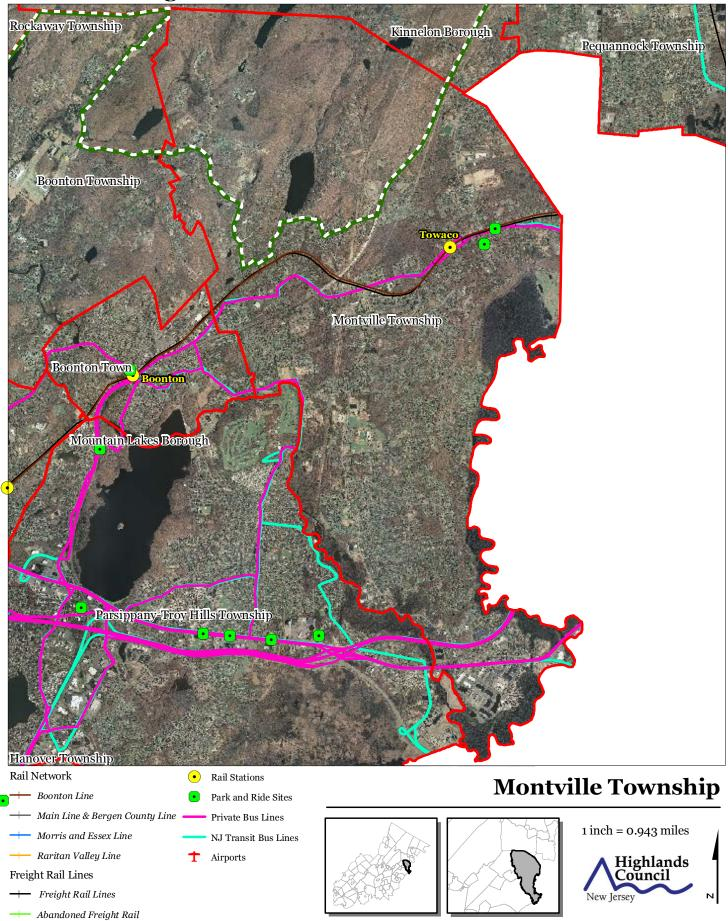


Exhibit X: Preserved Lands

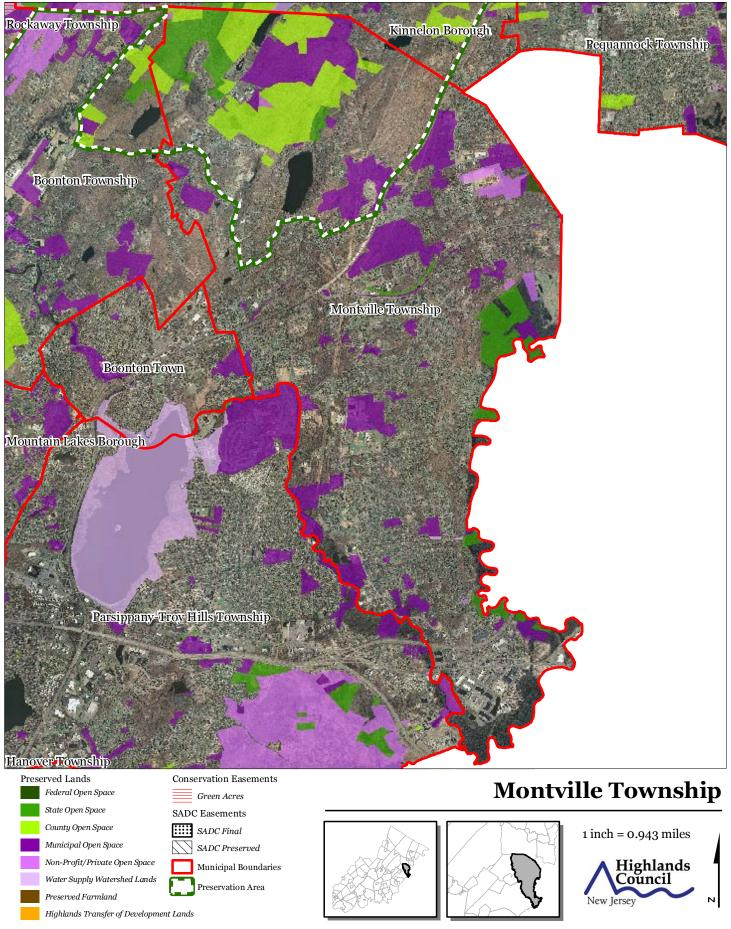
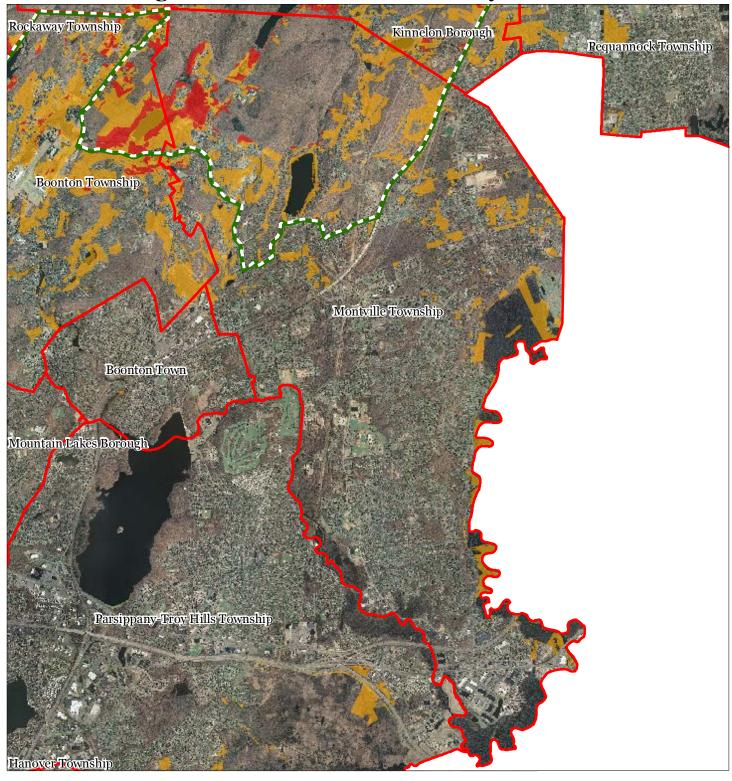


Exhibit Y: Highlands Conservation Priority Areas



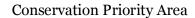
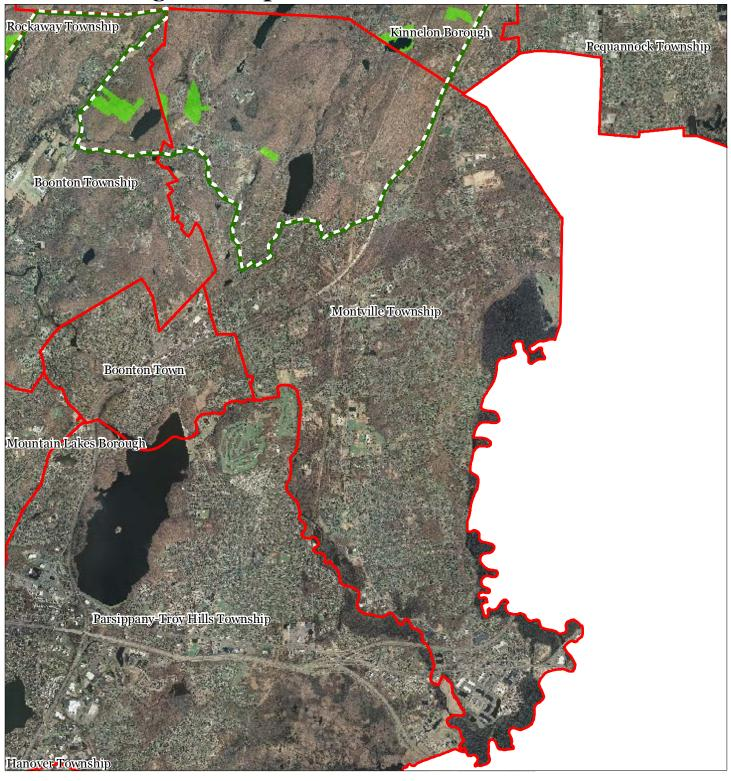






Exhibit Z: Highlands Special Environmental Zone



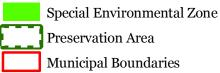
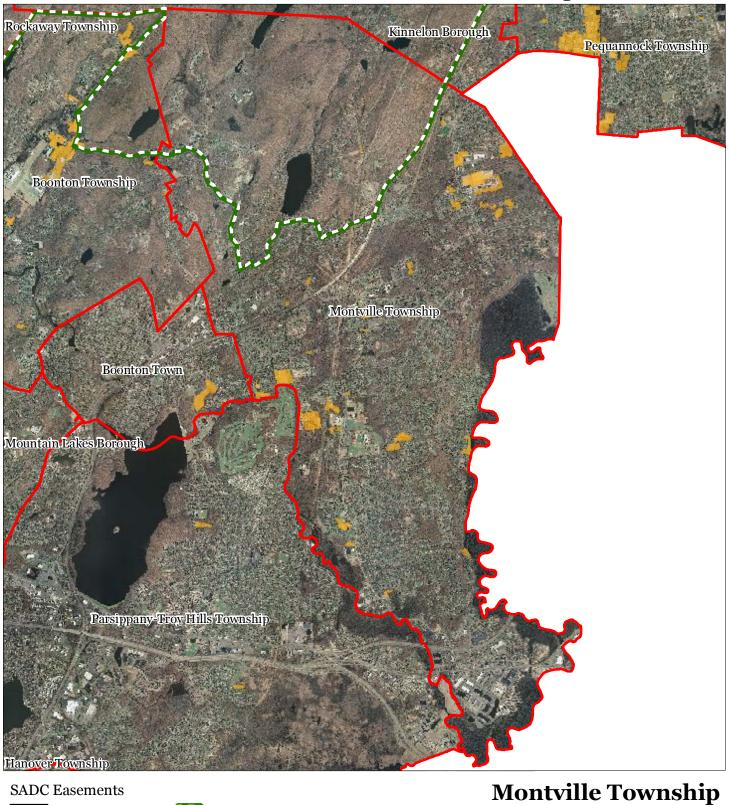
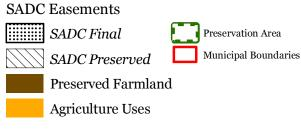






Exhibit AA: Preserved Farms, SADC Easements, All Agricultural Uses



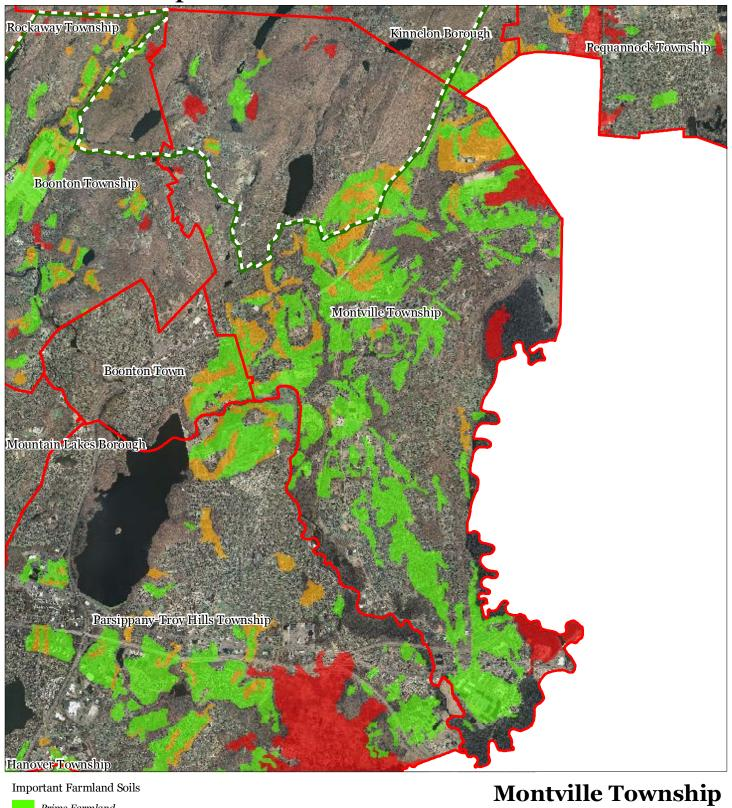


1 inch = 0.943 miles





Exhibit BB: Important Farmland Soils



Important Farmland Soils Prime Farmland Farmland of Local Importance Farmland of Statewide Importance Farmland of Unique Importance Preservation Area Municipal Boundaries



Exhibit CC: Historic, Cultural, and Archaeological Resources Inventory

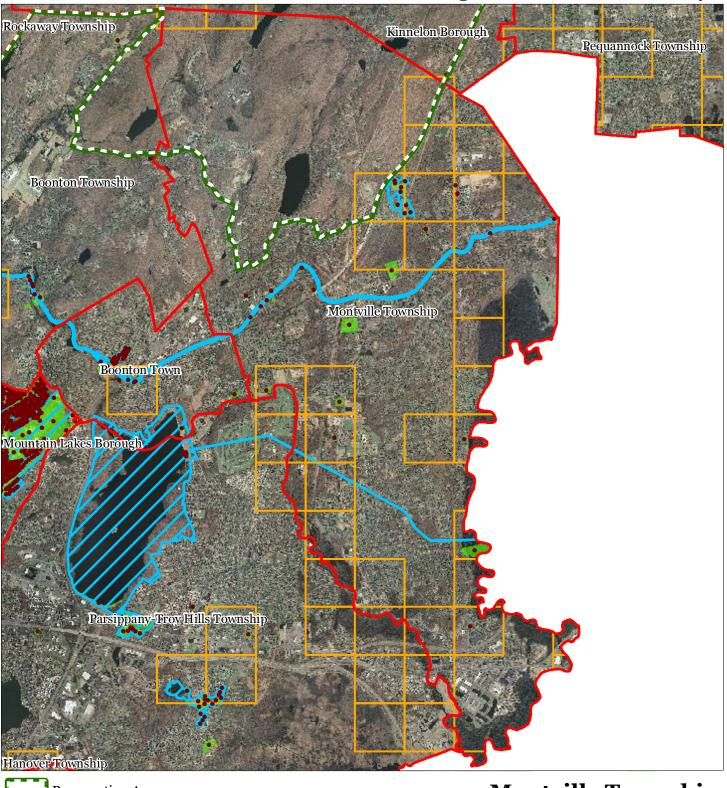
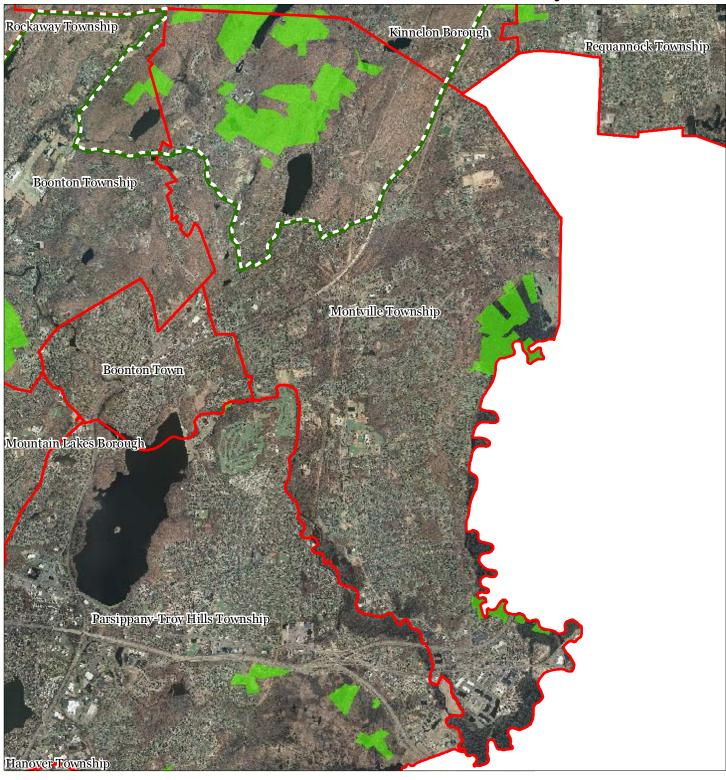








Exhibit DD: Baseline Scenic Resources Inventory



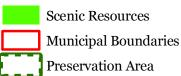




Exhibit EE. SDRP Planning Areas

